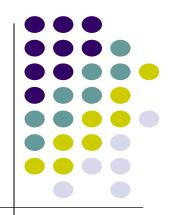
# THE RESIDENCES AT CENTRAL PARK 233 ARDAGH ROAD DEPUTATION



CITY COUNCIL
SEPTEMBER 19







# PROPOSAL HISTORY

### **ORIGINAL SUBMISSION**



- ONE 10-STOREY APARTMENT BUILDING
- FOUR 6-STOREY APARTMENT BUILDINGS
- TWENTY STACKED TOWNHOUSE UNITS

## **UPDATED SUBMISSION**



- ONE 8-STOREY APARTMENT BUILDING
- THREE 4-STOREY WALK-UP APARTMENT BUILDINGS
- THIRTY-SIX STACKED TOWNHOUSE UNITS





## PROPOSAL HISTORY

## **CURRENT SUBMISSION**









- 36 STACKED TOWNHOUSE UNITS
- 268 UNITS TOTAL
- 80.7 UPHA AFTER DEDICATION
   OF 0.20 HA MUNICIPAL PARK
  - 76.1 UPHA WITHOUT DEDICATION
- SUBSTANTIAL SEPARATION FROM
   ADJACENT PROPERTIES
  - 17.0 M SETBACK (EAST)
  - 13.0 M SETBACK (WEST)
- RETENTION OF MATURE
   VEGETATION ALONG PERIPHERY
  - 12.0 M (EAST)
  - 8.0 M + (WEST)
- 57 UPHA IS STILL HIGH DENSITY UNDER ARDAGH SECONDARY





## **40 FERNDALE DR**









- THREE 4-STOREY APARTMENT BUILDINGS
- RM2 SP-493
  - HEIGHT 18.0 M (SAME AS PROPOSAL)
  - DENSITY 7D UPHA

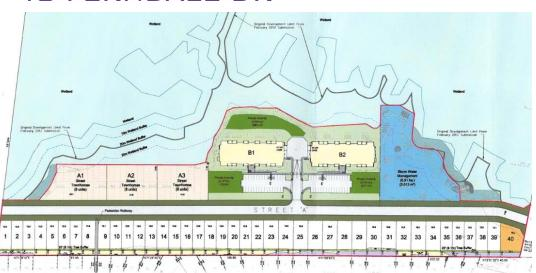
ARDAGH SECONDARY PLAN







## **40 FERNDALE DR**







- GREENWICH VILLAGE
- TWO 4-STOREY APARTMENT BUILDINGS
- RM2 SP-494
  - HEIGHT 18.0 M (SAME AS PROPOSAL)
  - DENSITY 70 UPHA
- VEGETATION CLEARED RIGHT TO SOUTHERN BOUNDARY
- ARDAGH SECONDARY PLAN

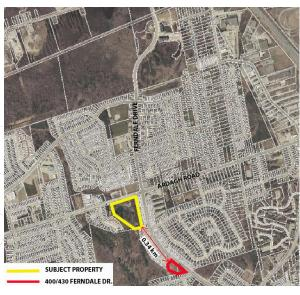






## 400/430 FERNDALE DR





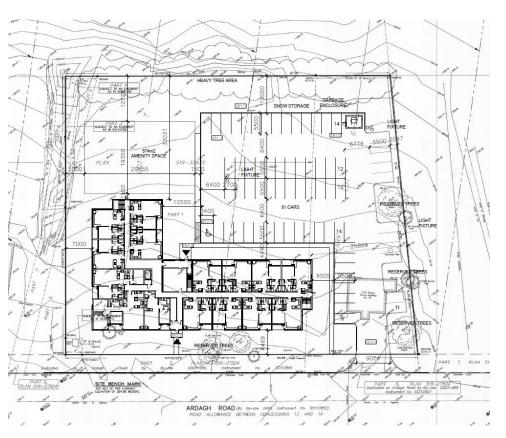
- PINEMOUNT DEVELOPMENTS
- ONE 4-STOREY APARTMENT BUILDING
- RM2-SP ZONING ENDORSED BY COUNCIL
  - DENSITY 84 UPHA
  - Height 13.0 M







## 76 & 84 ARDAGH ROAD





- Morra Homes
- ONE 3-STOREY APARTMENT BUILDING
- RM2-467 ZONING
  - Density 69 upha





# VISUAL IMPACT



## INTERSECTION OF FERNDALE DR & ARDAGH ROAD (LOOKING SW)







# VISUAL IMPACT









- RM2-441 ZONING
  - 5-STOREYS
  - 18.0 M HEIGHT
- MINIMAL BUFFERING TO ADJACENT LOW-DENSITY, SINGLE-DETACHED NEIGHBOURHOOD





 WE RESPECTIVELY REQUEST THAT THE ORIGINAL MOTION AS RECOMMENDED IN STAFF REPORT PLNO18-16 BE APPROVED AS WRITTEN.



PROJECT: 13-447 HEDBERN - ARDAGH | DATE: JULY, 2016

DRAWN BY: J.S.

FILE: 13-447 REVISED SITE PLAN.dwg

