
# Public Meeting Zoning By-law Amendment 101 Kozlov Street



May 8<sup>th</sup>, 2017 7:00pm City Hall – Council Chambers

# Site Context - Subject Lands & Surrounding Area



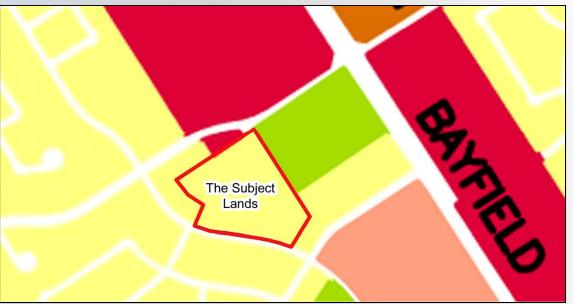
# The Subject Lands - 101 Kozlov Street

- 2.37 hectares (5.86 acres) in size
- Frontage (164m) on Kozlov street
- Existing 7-storey, 129 unit apartment building
- Vehicular access from Kozlov Street (two accesses)
- Approximately 200 existing parking spaces
- Portion of lands covered by wooded area (Part of Brown's Bush on adjacent property)



#### **Current Official Plan**

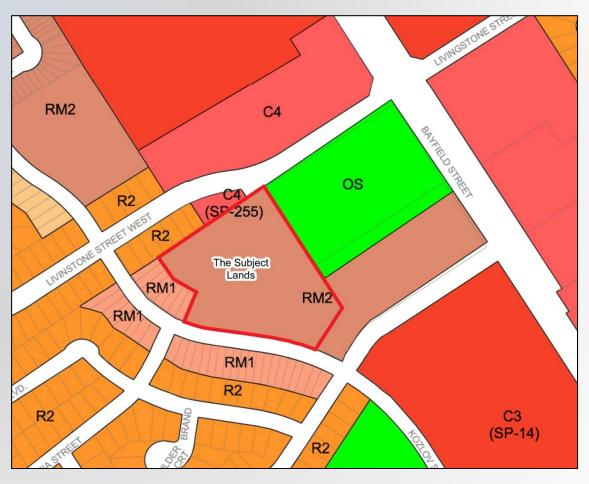
- Designation:
  - Residential
- Permitted Uses:
  - All forms and tenure of Housing
- Adjacent land uses include:
  - Residential
  - General
     Commercial
  - Open Space
  - Community Centre Commercial
- Adjacent to Intensification Node and Corridor





# **Current Zoning By-law**

- Zoning:
  - Residential (RM2)
- Permitted Uses:
  - Single detached dwelling
  - Two, three or more unit dwelling
  - Block/Cluster/Street townhouse
  - Stacked Townhouse
  - Walk-up Apartment
  - Converted Dwelling
  - Boarding, Lodging, Rooming House (Small & Large)



## **Proposed Development - Initial Submission**

- Zoning By-law Amendment application was filed on November 27, 2015
- 120 proposed stacked townhouse units + 129 existing apartment units (249 total)
  - Density: 106 units/ha
- Reconfigured parking area to provide 249 parking spaces for proposed and existing units (1 space per unit).
- Consolidated vehicular access driveway from Kozlov Street.



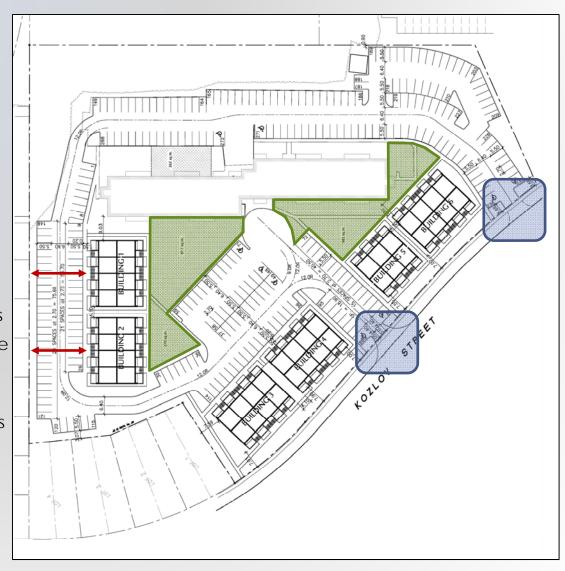
# **Proposed Development - Community Input Meeting**

- Community Input Meeting held on February 18<sup>th</sup>, 2016.
- Issues Identified:
  - Density
  - Privacy
  - Parking Supply
  - Traffic Flow
  - Decentralized Common Amenity Areas



## Proposed Development - Revised Plan

- 92 proposed stacked townhouse units + 129 existing apartment units (221 total)
- Response to Issues:
  - Reduced Density (120 to 92 Townhouses)
  - Revised Parking Supply/location
    - 1.15 spaces/unit
    - Balanced adjacent to units
  - Traffic Flow through the site
  - Units shifted
  - Maintain access points
  - Centralized Common Amenity Areas



# Proposed Development – Zoning By-law Amendment

	Required (RM2)	Proposed
Density	53 units per hectare	94 units per hectare
Gross Floor Area (max.)	60%	85%
Building Height	10m	12m
Height of Stacked Townhouse	3 Storeys	3.5 Storeys
Parking (min.)	1.25 spaces/unit for existing apartment = 160 Spaces 1.5 sapces/units for proposed stacked townhouse units = 138 spaces Total = 298 spaces	1.15 spaces/unit Total proposed = 288 spaces
Consolidated Amenity Space	1,104 m <sup>2</sup>	817 m²

#### **Proposed Development - Policy Support & Summary**

- Supported by intensification policies of the Provincial Policy Statement and the Growth Plan
- Consistent with the Intensification policies of the City of Barrie Official Plan
  - Within existing built-up area with municipal services already in place
  - Nearby existing community facilities, shopping centres, and employment areas
  - Location and design of proposed buildings is compatible with surrounding dwelling units and minimizes conflict between land uses.
- Intensification of an underutilized site
- Adjacent commercial & transportation corridors including several Public Transit Routes
- Subject lands are already well serviced by existing municipal services (water, sanitary, storm sewers)
- Rental units proposed