## **750 Mapleview Development Ltd.** Mapleview Development Ltd. Draft Plan of Subdivision D30-025-2021 City of Barrie

## **CONTEXT- COMMUNITY**



#### 750 Mapleview Drive East Mapleview Development Ltd.

### **CONTEXT- IMMEDIATE**



750 Mapleview Drive East Mapleview Development Ltd.



## **POLICY CONTEXT – OFFICIAL PLAN**

#### **CITY OF BARRIE OFFICIAL PLAN OFFICE CONSOLIDATION, 2018**



City of Barrie Official Plan, Schedule A Land Use Plan

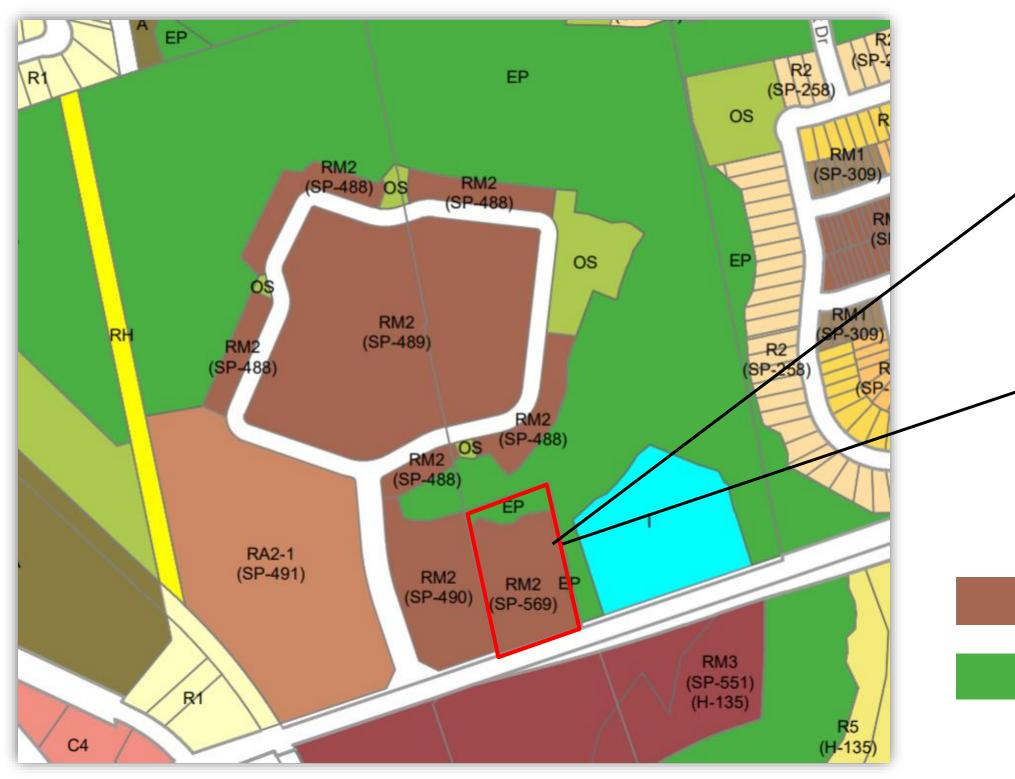
750 Mapleview Drive East Mapleview Development Ltd. Subject Lands

RESIDENTIAL



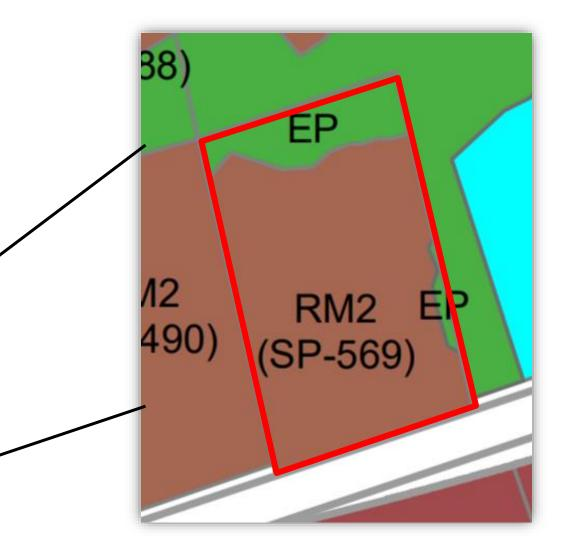
## **POLICY CONTEXT – ZONING**

#### **CITY OF BARRIE ZONING BY-LAW**



City of Barrie Zoning By-law 2009-141

750 Mapleview Drive East Mapleview Development Ltd.

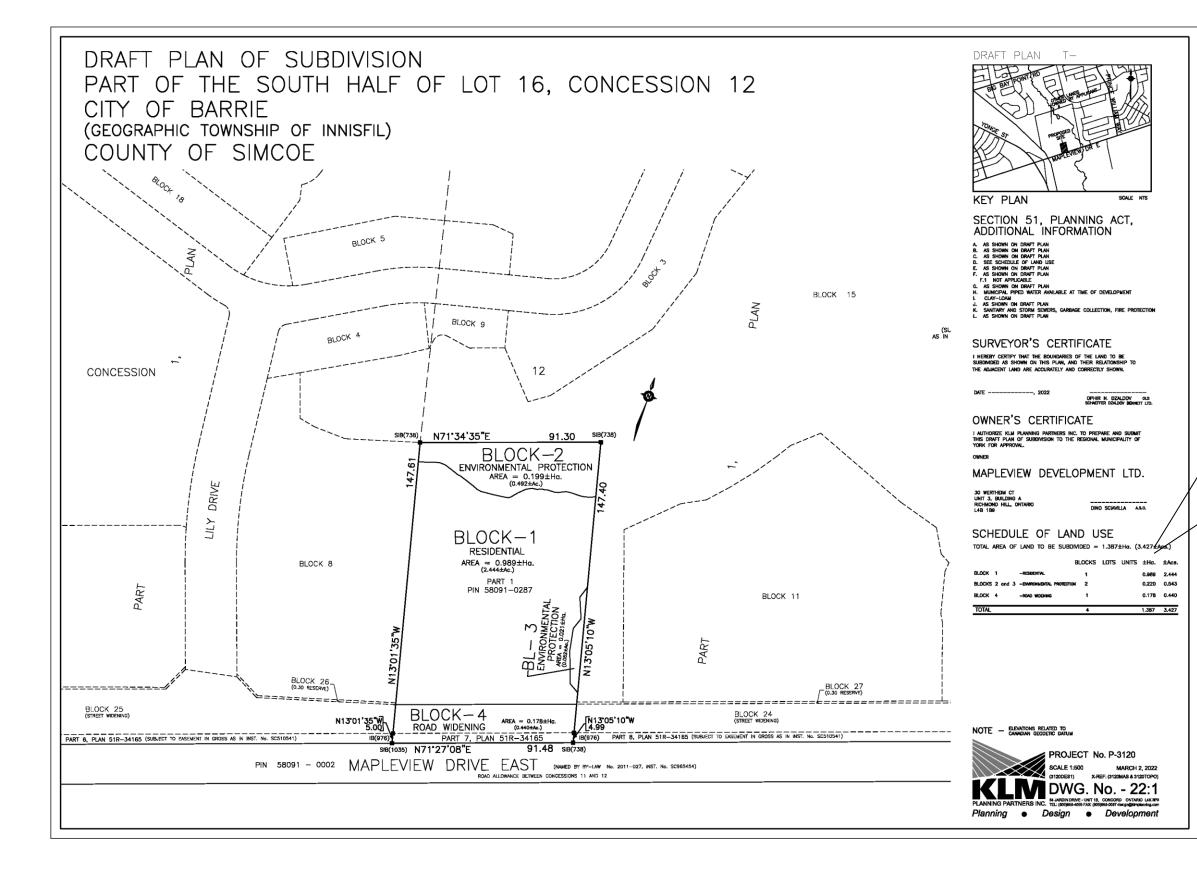


Residential Multiple Dwelling Second Density (RM2)(SP-569)

**Environmental Protection Zone** 



## **DRAFT PLAN OF SUBDIVISION**



#### 750 Mapleview Drive East Mapleview Development Ltd.

#### SCHEDULE OF LAND USE

TOTAL AREA OF LAND TO BE SUBDIVIDED =  $1.387 \pm \text{Ha}$ . (3.427 \pm \text{Acs.})

		BLOCKS	LOTS	UNITS	± <b>H</b> a.	±Acs.
BLOCK 1	-RESIDENTIAL	1			0.989	2.444
BLOCKS 2 and 3	-ENVIRONMENTAL PROTECTIO	DN 2			0.220	0.543
BLOCK 4	-ROAD WIDENING	1			0.178	0. <b>4</b> 40
TOTAL		4			1.387	3.427



# THANK YOU

