

A By-law of The Corporation of the City of Barrie to adopt an amendment to the Official Plan (O.P.A. #47)

WHEREAS, Section 21 of *The Planning Act*, R.S.O., 1990 Chapter P.13 authorizes councils to initiate an amendment to or repeal of any official plan that applies to the municipality;

AND WHEREAS, by Motion 15-G-065 the Council of The Corporation of the City of Barrie deems it expedient to pass such a by-law to adopt an amendment to the City of Barrie Official Plan.

NOW THEREFORE, the Council of The Corporation of the City of Barrie enacts as follows:

- 1. **THAT** Amendment No.47 to the Official Plan for the Barrie Planning Area attached to and forming part of this by-law, is hereby adopted.
- 2. **THAT** this By-law shall come into force and have effect immediately upon the final passing thereof.

READ a first and second time the 22nd day of June, 2015.

READ a third time and finally passed this 22nd day of June, 2015.

THE CORPORATION OF THE CITY OF BARRIE
MAYOR – J.R. LEHMAN
CITY CLERK - DAWN A. MCALPINE

TO THE
CITY OF BARRIE
OFFICIAL PLAN

OFFICIAL PLAN

FOR THE

CITY OF BARRIE

Amendment No. 047

	or the Barrie Planning Area was prepared by the Barrie General Council of the City of Barrie under the provisions of the , 2015.
Mayor	City Clerk
	poration of the City of Barrie by By-law No in an in ming Act, on the day of, 2015.
Mayor	City Clerk

BY-LAW NUMBER 2015-XXX

A By-law of the Corporation of the City of Barrie to adopt an amendment to the Official Plan (O.P.A. No. 47).

WHEREAS, Section 21 of The Planning Act, R.S.O., 1990 Chapter P.13 authorizes Council to initiate an amendment to or repeal of any Official Plan that applies to the municipality;

AND WHEREAS, by Resolution 15-G-XXX, the Council of the Corporation of the City of Barrie deems it expedient to pass such a by-law to adopt an amendment to the City of Barrie Official Plan;

NOW THEREFORE, the Council of the Corporation of the City of Barrie enacts as follows:

1. Amendment No. 47 to the City of Barrie Official Plan attached to and forming part of this bylaw, is hereby adopted.

READ a first and second time this day	of, 2015.
READ a third time and finally passed this _	day of, 2015.
Т	HE CORPORATION OF THE CITY OF BARRIE
M	ayor
-	lerk

This Amendment No.047 to the Official Plan for the Ci Barrie General Committee and adopted by the Council approved in accordance with the Planning Act as Amendr	of the Corporation of the City of Barrie, is hereby
Date	City Clerk

AMENDMENT NO. 47 TO THE CITY OF BARRIE OFFICIAL PLAN

TABLE OF CONTENTS

	Page
INTRODUCTION	
PART A - THE PREAMBLE	2
Purpose	2
Location	2
Basis	
PART B - THE AMENDMENT	3
Details of the Amendment	
Implementation	
Interpretation	
PART C - THE APPENDIX	

INTRODUCTION

PART A - THE PREAMBLE does not constitute part of this amendment.

PART B - THE AMENDMENT, consisting of the following text and map constitutes Amendment No. 47 to the Official Plan for the City of Barrie.

Also attached is **PART C - THE APPENDIX**, which does not constitute part of this amendment. This appendix contains the Public Meeting Minutes associated with this amendment.

PART A - THE PREAMBLE

PURPOSE

The purpose of this Official Plan Amendment is to amend Section 4.4.2.2(c) General Industrial and Section 4.4.2.4 Highway Industrial 400 to allow for outdoor storage activities in these designations and Schedule A of the Official Plan to reflect the proposed changes in the designation of the parcels.

LOCATION

Both of the text amendments to Section 4.4.2.2(c) and Section 4.4.2.4(c) as well as the amendment to Schedule A of the Official Plan will apply to all Industrial designated lands across the entire City of Barrie.

BASIS

On May 26, 2014, City Council adopted motion 14-G-081 regarding the "Permitted Uses within the Industrial Section (7.0) of the City's Comprehensive Zoning By-law 2009-141" as follows:

"That a public meeting be scheduled to consider amending the City of Barrie's Official Plan and Comprehensive Zoning By-law and the Site Plan Control By-law, as discussed in Staff Report PLN011-14 (PLN011-14(File D14-IND) (Pending #: P94-04);

That staff review allowing outdoor storage of non-aggregate materials and finished products as an accessory use in all industrial zones, subject to appropriate screening requirements to be enforced through site plan control or other zoning standards, as a potential change to be discussed at the public meeting."

The policies contained in this amendment will allow for outdoor door storage to be a permitted within the General Industrial and Highway 400 Industrial designations subject to the appropriate screening and shall be enforced through Site Plan Control.

PART B -- THE AMENDMENT

DETAILS OF THE AMENDMENT

That Section 4.4.2.2(c) and 4.4.2.4(c) of the Official Plan is amended to read as follows:

4.4.2.2 GENERAL INDUSTRIAL

(c) Industrial areas adjacent to residential lands shall be placed in a separate category in the Zoning By-law and will permit a greater range of non-industrial, service based uses such as recreational uses, sports facilities and other service-based industrial uses. Open storage activities shall be permitted subject to the appropriate landscaping and screening.

4.4.2.4 HIGHWAY 400 INDUSTRIAL

(c) In recognition of the importance on the Highway 400 corridor as the visual gateway into the City, the industrial areas adjacent to the highway shall be placed in a separate category in the Zoning By-law and have a more restricted range of permitted Industrial uses. This zoning category will allow for open storage activities subject to the appropriate screening and landscaping, which will be addressed through Site Plan Control. Any new development or redevelopment within the area be subject to higher development standards with the intention of screening the industrial functions of the site from the Highway.

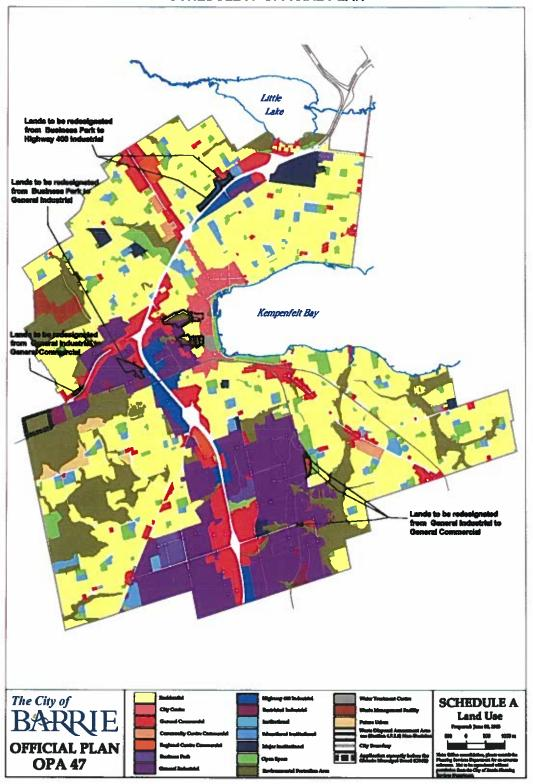
IMPLEMENTATION

This Amendment will provide the policy basis to allow for Open Storage in the General Industrial and Highway 400 Industrial designations, subject to the appropriate landscaping and screening and shall be enforced through Site Plan Control.

INTERPRETATION

The provisions of the Official Plan, as amended from time to time, shall apply in regard to this Amendment.

SCHEDULE A- OFFICIAL PLAN



PART C - THE APPENDIX

TABLE OF CONTENTS

	Page
STAFF REPORT PLN011-14	6
MINUTES OF THE GENERAL COMMITTEE PUBLIC MEETING	29
STAFF REPORT PLN023-14	32
COUNCIL RESOLUTION	51

STAFF REPORT



STAFF REPORT PLN011-14

March 31, 2014

Page: 6 File: D14-IND Pending # P94/04

TO:

GENERAL COMMITTEE

SUBJECT:

PERMITTED USES WITHIN INDUSTRIAL SECTION (7.0) OF THE

CITY'S COMPREHENSIVE ZONING BY-LAW 2009-141

PREPARED BY AND KEY

CONTACT:

S. FARQUHARSON, B.URPL, M.C.I.P., R.P.P.,

DEVELOPMENT PLANNER, EXT. #4478

SUBMITTED BY:

S. NAYLOR, MES, M.C.I.P., R.P.P., DIRECTOR OF PLANNING

GENERAL MANAGER

APPROVAL:

S. NAYLOR, MES, M.C.I.P., R.P.P.

GENERAL MANAGER OF INFRASTRUCTURE, DEVELOPMENT &

CULTURE (ACTING)

CHIEF ADMINISTRATIVE OFFICER APPROVAL:

C. LADD, CHIEF ADMINISTRATIVE OFFICER

RECOMMENDED MOTION

 That a public meeting be scheduled to consider amending the City of Barrie's Official Plan and Comprehensive Zoning By-law and the Site Plan Control By-law, as discussed in Report PLN011-14.

PURPOSE & BACKGROUND

<u>Purpose</u>

8. The purpose of this Staff Report is to recommend that a Public Meeting be held to consider amending the City's Official Plan and Zoning By-law to accommodate suggested changes identified by staff as a result of the Industrial Use Rationalization Review, and to consider changes to the City's Site Plan Control By-law as a result of the same Review.

Background

- 9. In 2002, the City completed an industrial land use supply survey in an effort to better understand the impact of any proposed changes to the industrial section of the Zoning By-law. As a result of this analysis, staff prepared Staff Report PLN030-05 recommending changes to the Industrial Policies contained within the City's Official Plan, as well as to the "Definition" and "Industrial" sections of the City's Comprehensive Zoning By-law 85-95.
- 10. Prior to the review, the Industrial Section of the Zoning By-law included four categories. The purpose of these zone categories were as follows:
 - a) Business Park (BP) zone: at that time, this was a fairly new zoning category and was created to develop areas as prestige industrial lands with a "campus like" feel and subject to higher standards.

- b) Restricted Industrial (M1) and Heavy Industrial (M2) zones: the Restricted Industrial (M1) applied to lands situated along Highway 400. The primary difference between the M1 and the M2 zones was that the M2 zone allowed for the outdoor storage of goods and material and permitted uses such as Foundries, Concrete Products, Data Processing Centres and Automotive Repair Establishments.
- c) Special Industrial (M3): the most restrictive zone, intended for traditional industrial uses, which were not deemed to be appropriate for other zones in proximity to other non-industrial zones due to noise, vibration, potential impact on ground water, or noxious emissions (odour).
- 11. As a result of the 2002 review, the Industrial zones were divided into 5 new categories, in an attempt to provide a greater flexibility in the Industrial zones. These new zones included Business Park (EM1); Highway 400 (EM2); Service Industrial (EM3); General Industrial (EM4); and Restricted Industrial (EM5).
- 12. The genesis of this report was mainly due to the volume of concerns and applications for amendments received by the City for uses that are currently not permitted. In response to these requests, staff reviewed what revisions may be needed and appropriate to recognize a changing industrial landscape, keeping in mind that the concerns being expressed may be, at least partially, due to fluctuating economic conditions.

INDUSTRIAL USE ANALYSIS

- 13. The analysis conducted for undertaking this Review included the following:
 - Review of Provincial Policy and Guidelines;
 - · Review of City Policies and Related Studies;
 - Comparison with Other Municipalities; and
 - Stakeholder Consultation.
- 14. Each of these items is discussed in more detail below.

Provincial Policy Statement (2014) (PPS) and The Places to Grow (2006) (The Growth Plan)

- 15. The Provincial Policy Statement (2014) has been reviewed as part of the overall policy context related to the long range planning for employment (Industrial) lands in the Province. The PPS encourages Planning authorities to promote economic development and competitiveness by:
 - a) Providing for an appropriate mix and range of employment and institutional uses to meet long term needs;
 - b) Providing opportunities for a diversified economic base, including maintaining a range and choice of suitable sites for employment uses which support a wide range of economic activities and ancillary uses, and take into account the needs of existing and future business;
 - c) Encouraging compact, mixed-use development that incorporates compatible employment uses to support liveable and resilient communities; and
 - d) Ensuring the necessary infrastructure is provided to support current and projected needs.

The PPS also requires Planning authorities to plan, protect and preserve employment areas for present and future uses, thereby allowing conversions within employment areas to non-

employment uses only through a comprehensive review. This is only where it has been demonstrated that the land is not required for employment purposes over the long term and that there is a need for the conversion.

A review of the City's Municipal Comprehensive Review and its conclusions will be discussed later in this report.

16. The Growth Plan provides direction on matters of growth for the Greater Golden Horseshoe and how employment lands should be protected and developed. The lands that are designated for employment should be preserved in order to provide future economic opportunities. As part of this review of existing permitted uses in the industrial areas staff have considered The Growth Plan's goal to provide for an appropriate mix of employment uses including industrial, commercial and institutional uses to meet long-term goals, while at the same time preserving and ensuring that there is sufficient land available for employment and to remain economically competitive.

Ministry of Environment (MOE) D-6 Guideline (Compatibility between Industrial Facilities and Sensitive Land Uses)

- 17. The Ministry of Environment's 1995 "Guideline for Land Use Compatibility" provides recommendations for addressing land use patterns which may cause environmental or public health and safety concerns. The intent of the Guideline is to prevent or minimize the encroachment of sensitive land use upon industrial land use and vice versa, as these two types of land uses are normally incompatible, due to possible adverse effects on sensitive land use created by industrial operations. This can be achieved through the use of buffers and separation of uses.
- 18. These Guidelines are important when considering revising the permitted uses within the industrial zones. If a sensitive use is allowed within the separation distance to a higher Class Industrial Facility, it could limit the existing industries' practices and possibility of expansion, or perhaps require the installation of mitigation measures that might not otherwise be necessary. Sensitive uses such as a Place of Worship, Daycare, etc., require separation from heavier industrial uses due to the outputs that can potentially come with industrial operations. It may not be appropriate for the above mentioned sensitive land uses to be located within the 300 metres of the property line of a Class 3 Industrial Facility, without appropriate mitigation measures in place. Typically, these types of sensitive uses do not request to be located in these areas but rather in closer proximity of Class 1 Industrial Facilities, where the impact would be negligible. The classification of each type of industrial facility does not specify a particular industry, but rather maintains a broad scope of potential uses. In addition, the Ministry has a Certificate of Approval process which complements the Guidelines by providing regulatory frame work that is applied on a site specific basis. A further detailed review of the D-6 Guidelines and how they are to be applied to industrial uses can be found in Appendix "A" of this report.

City of Barrie Official Plan

- 19. The Official Plan designates industrial lands into five different categories which include: General Industrial; Business Park; Highway 400 Industrial; Restricted Industrial; and Extractive Industrial (Appendix "B"). The Official Plan polices are intended to provide sufficient flexibility to allow for the changing and diverse needs of industry while at the same time ensuring that industrial development continues to occur.
- 20. Each one of the designations provides opportunities for industrial uses to operate in harmony with similar uses. In order to understand the basis for uses being allowed in certain designations, a review of the intent of each designation should be considered. A general outline of the policies is included in Appendix "C".

21. There are various properties within the industrial areas that have existing Special Provisions applied to them to identify uses that are not permitted as of right in the industrial zones. A component of this review is to identify and recognize any uses and determine if they are appropriate for the industrial area.

Existing Industrial Zones under Zoning By-law 2009-141

In order to understand any potential changes to the Industrial Section of the Zoning By-law, a general review of the existing zoning categories is described below. This provides an overall view of what uses are currently permitted in each of the zones and how much each zone makes up for industrially zoned lands within the City.

Business Park (EM1)

22. As identified in the Official Plan, the Business Park zone strives to maintain the goals set out in the Business Park designation. This includes promoting prestigious industrial and office uses such as corporate administration offices; business and professional uses; research and development facilities; and high technology manufacturing or assembling operations. The EM1 zone also permits commercial uses such as assembly hall, bank, conference centre, fitness or health club, hotel/motel, veterinary clinic as well as institutional uses such as commercial schools and day nurseries. Of the City's total industrial land inventory, approximately 6.6% (81.8 hectares) is zoned EM1.

Highway 400 Industrial (EM2)

- 23. The City of Barrie is fortunate to have a 400 series Highway within the City limits. This type of exposure, connections to markets and high volumes of vehicular traffic are attractive to businesses and industry wishing to locate in Barrie. Since these lands often provide the first impression of the City of Barrie, it is important to ensure that a high level of design and standards are maintained.
- 24. The majority of the lands within the EM2 zone have been developed, but those lands that are vacant require protection from uses that may not be appropriate along the Highway 400 corridor. The EM2 zone accounts for approximately 9.5% (118.2 hectares) of the industrially zoned lands within the City.

Service Industrial (EM3)

25. The Service Industrial zone, which accounts for approximately 26% (323.7 hectares) of industrially zoned lands within the City, is the most permissive in terms of allowing for uses that are not typically thought to be "traditional" industrial uses. The intent of the EM3 zone is to provide a transition between heavy industrial uses and non-industrial uses. The uses generally found within this zone are non-traditional, quasi-commercial uses, which have less impacts (i.e. traffic movement and compatibility) on non-industrial uses. This zone allows for more commercial uses than any other industrial zone, which ensures that there is flexibility in the permitted uses and provides a transition and separation to heavy industrial uses.

General Industrial (EM4)

26. The General Industrial (EM4) zone forms approximately 55% (685.8 hectares) of all industrially zoned lands within the City. This zone permits more traditional manufacturing and processing industrial uses. This zone is typically situated away from sensitive land uses such as residential and institutional (places of worship and school), due to the nature of uses being potentially noxious. The uses within this zone tend to cluster together in order to maximize the existing infrastructure and to have a minimal impact on the surrounding land uses.

Restricted Industrial (EM5)

27. The Restricted Industrial zone only permits those uses that have potentially adverse impacts, and are only permitted on a site specific basis through an amendment to the Official Plan. This zone accounts for approximately 2.3% (28.4 hectares) of industrial lands within the City, the least out of all industrial zones. The intent of only permitting this zone in certain areas of the City is typically due to the nature of the uses that are permitted within the zone. These areas are characterized by uses that require a greater separation to sensitive uses, which can be adversely impacted by the industrial operations.

Municipal Comprehensive Review

- 28. The City of Barrie retained Watson & Associates to complete a municipal comprehensive review of the employment lands in the City as part of the City of Barrie Growth Management Strategy, for the Employment Lands Municipal Comprehensive Review Phase 3, which was completed in November 2011. The intent of the review was to ensure that the City of Barrie is better positioned to have the ability over the long term to attract and retain industries. The Phase 3 report (MCR), states that the City has 705 net hectares of developed employment lands, with the majority of those lands being located in the 400 East and 400 North Employment Areas. The majority of the City's manufacturing base is located in the 400 East Employment Areas, while 400 West Employment Area is generally made up of multi-tenant industrial and commercial development.
- 29. Even with the quantity of availability of vacant employment lands there is a limited choice for large parcel sizes, which limits large scale industrial users from locating within the City. The City is expected between 2010-2031 to add a total of 12,550 jobs on its employment lands; with a land demand of 433 net hectares. In order to accommodate the projected employment needs a minimum of 119 net hectares within the annexed lands will be required. The annexed lands are proposing to provide in excess of 119 net hectares which would ensure that sufficient employment lands are being planned and accommodated for within the annexed lands.

Economic Development Strategy and Action Plan 2009-2014

30. The City of Barrie Economic Development Strategy was completed in partnership with Millier Dickenson in order to identify strategic directions and objectives that support the City's current economic base strengths and incorporate new economic growth opportunities. While this strategy is dated, staff feel that the direction of this Industrial Rationalization report is in keeping with current thinking. This report has been written with the goal of strengthening the economic base of the City of Barrie.

Review of Other Municipality's Industrial Zones

- 31. In determining if revisions should occur within the Industrial Section of the Zoning By-law, one of the methods staff used was to review the Zoning By-laws of various municipalities in southern Ontario. The municipalities that staff reviewed included the Cities of London; Guelph; Kingston; Kitchener; Waterloo; Windsor; Brantford; Oshawa; Hamilton; and the Town of Newmarket. These municipalities were selected due to their size and location in southern Ontario. It was also felt that these municipalities were appropriate comparators as they likely have been subject to similar market forces and demands as has been experienced in the City of Barrie.
- 32. It was found during this review, that some municipalities have similar industrial zones with similar uses permitted as the City of Barrie, which reinforced that uses permitted in the industrial zones are in line with the other Ontario municipalities. In some cases, however, the sampled municipalities' permitted uses which are currently not permitted with the City of Barrie's industrial zones, including institutional type uses such as places of worship and educational institutions, as

well as free standing restaurants. These discrepancies were noted and specifically reviewed to determine if staff felt that some or all would be appropriate for inclusion within City industrial zones.

Stakeholder Consultation

- 33. Industrial stakeholders/land owners, realtors and manufacturers were provided with a discussion paper providing general information about the Industrial Rationalization Review and invited to provide written comments and/or to meet with staff. As a result, 17 items of correspondence were received and 18 meetings were held. The intent of the consultation was to engage those individuals that are impacted by any changes that may occur within the Industrial Section of the Zoning By-law. Comments expressed varied from concerns about additional uses increasing traffic and pedestrian movement, to desire for additional retail service uses. The industrial land owners/stakeholders/realtors generally wanted to see the industrial zones permit more commercial type uses, while manufacturers preferred to see no additional commercial uses, since there are limited lands within the City of Barrie where industrial uses can locate. All respondents agreed that noxious uses should remain in the EM5 zone, and be kept on the outer limits or in areas of the city, away from sensitive uses such as residential, schools, places of worship, and daycares.
- 34. Some of the common responses from the industrial land realtors were that the current supply of available vacant industrial lands met their required needs and there was sufficient land for existing industries for potential expansion of existing operations. None of those consulted wanted to have Site Plan Control extended to all Industrial Zones, with the majority preferring to have no Site Plan Control requirements applied in any of the Industrial Zones.

Criteria

- 35. Based upon the discussions and correspondence received, the two primary challenges amongst the stakeholders appear to be: perceived inflexibility of permitted uses within the current Industrial Zones; and that certain uses were being unnecessarily prohibited from locating in areas felt to be appropriate for these uses (particularly when the same or similar uses are being permitted in close proximity to these areas).
- 36. The approach which staff employed was to develop a list of criteria that would assist in grouping uses with similar characteristics, as opposed to maintaining a zoning distinction based upon more traditional definitions of "industrial", "commercial" and "institutional" uses. The premise is that if uses exhibit similar characteristics such as locational requirements, parking demands, access and emissions, they are likely compatible with one another.
- 37. Staff utilized 4 criteria to help determine the compatibility of land uses. The four different variables include:

<u>Type of roadway</u> – Which type of road system would be an appropriate location for that use (highway, arterial, or collector)? This provided an indication as to what uses benefit from being located on a roadway which carries significant traffic with exposure to the travelling public versus uses which are more destination oriented.

<u>Lot Size</u> – What lot size is required for the use and does it require a stand-alone building or can it be part of a multi-tenant building?

<u>Traffic Generation</u> – Staff reviewed the uses in the context of the Trip Generation Manual, 9th Edition, Institute of Transportation Engineers, 2012. The Trip Generation Manual is a collection of trip generation studies submitted voluntarily to the Institute of Transportation Engineers which are used as guidelines for estimating trip generation for various land uses. This provided staff

with an indication of what uses generated the most traffic and where they should be located within the industrial zones.

<u>Emissions</u> – The purpose of reviewing what potential emissions are produced is to ensure the emissions would not have a negative impact on the existing operations of surrounding uses or potential expansion.

Preliminary Conclusions

38. Based upon the above review, meetings and evaluation of the criteria, staff drew preliminary conclusions related to: number of industrial zones; permitted uses within each zone; zoning for specific land areas; applicability of Site Plan Control to industrial uses; and definitions Based upon these preliminary conclusions a brief preliminary discussion paper was prepared and provided to the development community in December, 2013. This discussion paper was intended to provide stakeholders with an opportunity for further feedback. The discussion paper and comments received are reviewed below:

Proposed Revisions

39. Through the review of the various variables and what uses are compatible with each other, staff proposed that the existing five industrial zones be reduced to four, which would allow for more flexibility in the permitted uses, while at the same time protecting traditional industrial uses. The following provides a general outline of each of the proposed zones and what characteristics are envisioned in the industrial areas. The proposed changes to the allowable uses in Table 7.2 of the Industrial Section of the Zoning By-law are discussed below and are illustrated in Appendix "D" of this report. The revised chart shows what uses have been added to the Highway Industrial zone and the creation of the LI zone.

Light Industrial (LI) Zone

- 40. The Light Industrial (LI) zone is a combination of the existing EM1 and EM3 zones, which are comprised of uses that are considered to be quasi-commercial and industrial based. These areas are characterized as being typically located on local, collector and arterial roadways and generate a moderate amount of traffic. The LI zone provides a balance of manufacturing, quasicommercial and services based uses that support both the non-industrial and industrial uses of the area. The proposed uses of the Li Zone would be located on lands along local and collector roads and arterial road frontages. These areas would provide a buffer between traditional industrial uses and sensitive land uses. More sensitive land uses such as Places of Worship, Daycare, and Private Academy would be permitted subject to conformity to specific Official Plan policies, and approval of a site-specific Zoning By-law Amendment. This would ensure that those uses would not have an adverse and unintended impact on the existing industrial uses from continuing the operations of the use or potential expansions. It is important to note that sensitive land uses have more opportunity to locate in other parts of the City, while industrial uses are more limited. The proposed LI zones are outlined in Appendix "E" of this report.
- 41. The comments that staff received from the industrial community generally supported the recommendation to collapse the Business Park (EM1) and Service Industrial (EM3) Zones into a single Light Industrial (LI) Zone.
- 42. The industrial stakeholders/land developers also provided comments that uses such as "Places of Worship", "Day Nursery", and "Private Academy, Philanthropic or Religious School" should be permitted as-of-right in industrial zones. The stakeholders were not in favour of a requirement to submit a Zoning By-law Amendment to allow these uses citing time and cost considerations.
- 43. A comment received questioned why staff did not consider adding Private Club into the LI zone. In reviewing the existing definition of a Private Club, it has been determined that the use is a

combination of existing allowable uses such as Hotel/Motel and Assembly Hall, which are proposed to be permitted within both the LI and Highway Industrial (HI) zones. Therefore, staff does not foresee an issue with allowing for Private Clubs to be permitted in the new LI zone, as this is a use that does not require highway exposure.

44. One additional use that has been requested is that of Funeral Service Provider. A Funeral Service Provider would only provide services that would prepare the preparation of human bodies for internment or cremation. The difference between this and that of a Funeral Establishment (permitted in commercial zones currently) is that there would be no public viewings of human remains or religious services which would typically generate more traffic to/from the site which could may impact industrial traffic flow for the surrounding industrial uses. Staff therefore are recommending that a Funeral Service Provider be a permitted use in the LI zone exclusively.

Highway Industrial (HI) Zone

- 45. The Highway Industrial (HI) zone would remain the same as the existing 400 Highway Industrial (EM2) zone, with the addition of Medical Office and Industrial School as permitted uses. The intent of this zone is to take advantage of the exposure to a substantial number of vehicles every year travelling on Highway 400. Showcasing these lands, that are close to major infrastructure allowing for the movement of materials and finished product, attracts business and industry to these locations. The sites would remain subject to site plan control in order to ensure that a high level of design is being maintained on the sites.
- 46. The Highway Industrial Zone generated the most discussion as there was a sentiment that the zone remains too restrictive and that the only additional uses that were included were Medical Office, and Industrial School within a fully enclosed building. Staff have reviewed the request for inclusion of a Financial Institution, and agree provided it is located within a multi-use building (i.e. not a stand-alone building). For example, if a Financial Institution wanted to locate its offices within the HI zone, and wanted to include a bank branch on the main floor, the existing policies would not permit this. However, by allowing for the bank to be able to locate within the building, it would allow for further flexibility in the allowable uses in the HI Zone.
- 47. It was also suggested that Fitness or Health Clubs, Recreational Establishments, Veterinary Clinics, Academic Institutions, Places of Worship, Service Stores and Funeral Establishments all be permitted within the HI zone. Staff believe that these uses do not require Highway 400 exposure and can be located in either the LI or GI zones. Staff believe that protecting the Highway 400 corridor for uses that rely upon the visibility the most is very important, and uses which can locate in other areas and upon which permitted uses do not directly rely upon should be encouraged to locate in other zones. The areas that will be subject to the HI zone are illustrated in Appendix "F".

The General Industrial (GI) Zone

The General Industrial (GI) zone accounts for the largest amount of lands within the City's industrial land inventory. The proposed GI zone maintains the existing permissions of the existing EM4 zone. Many of the uses within this zone are traditional industrial uses which include manufacturing, processing and warehousing. While these areas have frontage along arterial roads, they are mostly located along local roads and are within close proximity to Highway 400. This allows for connections to major transportation routes for efficient movement of products and goods. Due to the necessity of efficient truck movements, and the reduced exposure to the travelling public, commercial uses within these areas is not recommended. In staffs' opinion, sensitive land uses (residential, places of worship, schools) and well as commercial uses should be restricted in the new GI Zone. The lands that will be included in the GI zone are shown on Appendix "F".

48. In regards to the responses that staff received with respect to the allowable uses in the General Industrial (GI) zone, there were no comments regarding the permitted uses, and that uses should be added or eliminated.

Restrictive Industrial (RI) Zone

- 49. The Restrictive Industrial (RI) zone is intended to permit a wide range of uses that are regarded as having potentially adverse impacts and therefore require separation from those areas and uses that are considered to be sensitive. This zone accounts for the smallest portion of the industrial land inventory, but requires particular attention and protection as the permitted uses have limited areas within the City to locate. These areas are reflected under the current zoning classification of EM5.
- 50. The only point of discussion that staff have received in regards to the Restrictive Industrial (RI) was that it should permit Industrial Schools. Staff do not feel that an Industrial School should be permitted as the RI zone is meant to be located in areas of the City where industries having potential adverse impacts are to locate, and that by permitting Industrial Schools (which are permitted in other zones), the already limited land availability for these uses would potentially be further reduced. The lands proposed to be located within the proposed RI zone are shown on Appendix "G".

Site Plan Control

- The Zoning By-law and the MOE Guidelines currently provide a level of protection from potential adverse impacts and land use compatibilities. However, the City would be able to provide further protection for industrial and sensitive land uses, with the implementation of Site Plan Control on all industrial zoned properties. This would ensure that any future development would occur in a manner with minimal impact to surrounding uses, and would address broader issues such as drainage, water and wastewater servicing, traffic and air/noise impacts. Site Plan Control would also allow for the City to further direct site specific issues through site design (including outside storage of materials, product and equipment) to building design and placement. The existing Site Plan Control By-law only applies to lands that are zoned EM1, EM2 and those lands that are industrially zoned that are adjacent to lands designated or used for residential purposes and those properties that have frontage on various arterial roads. It should be noted that Site Plan Control is delegated to staff, however a "bump up" provision would be retained. In addition, staff has the ability to exempt development from Site Plan Control depending on site specific circumstances on an as needed basis.
- 52. The preliminary conclusions suggested that consideration be given to amend the existing Site Plan Control By-law to include all industrially zoned lands. Through the discussions with the members of the industrial community, there were concerns that this would add additional time and cost to the process and would potentially inhibit the industrial sector from growing and expanding. This was one item that all those who participated in the follow up meetings concurred that Site Plan Control should not be established for all industrial zones. There was a general (but not unanimous) acknowledgment that Site Plan Control is a benefit in certain zones such as the Highway Industrial and those that are adjacent to residential areas and along arterial roads, and that the existing Site Plan Control policies remain as is. Staff concur with retaining the status quo with respect to applying Site Plan Control, but will also continue to recommend that Site Plan requirements be applied in situations where it is felt warranted (although this could only be required where there is an Official Plan and Zoning By-law Amendment application).

Definitions

- As part of the review of Industrial zones a review of Section 3.0 "Definitions" was also conducted. As a result of this review, as well as comments received through stakeholder consultation, the following definitions are to be reviewed:
 - a. Funeral Service Provider
 - b. Manufacturing and Processing
 - c. Warehousing
 - d. Private Academy, Philanthropic or Religious School

The final wording of the definitions will be provided at the statutory public meeting, however an overview of the intent of why the changes are required is provided below.

- 54. The a proposed new use of a "Funeral Service Provider" is provide a separation from the existing use of a "Funeral Home Establishment", as defined in the Zoning By-law. The main difference between the two uses is that a Funeral Service Provider would not open to the general public for purpose of related coordination of rites and ceremonies (i.e. wakes, celebration of life), where the Funeral Home Establishment would be permitted to provide a boarder range of services.
- As a result of the comments received from stakeholders and the number of public inquiries made, the definition of "Manufacturing and Processing", requires further review to ensure that proposed uses are properly captured. This would ensure that manufacturing and processing uses are further refined and provide greater flexibility to wider range of uses within the industrial areas.
- By clarifying the definition of "Warehouse", it would provide further explanation to the types of uses that would be permitted. The existing definition does not provide clear direction of the uses that would be permitted as a warehouse use. It is the opinion of Planning staff that the existing definition required further expansion which would provide greater flexibility to wider range of uses.
- 57. A "Private Academy, Philanthropic or Religious School" is a proposed new use within the industrial area. As such, it is important that the definition does not affect the existing industrial operations of the area. These types of uses are currently located within the industrial area by way of Special Provision or Temporary use By-law. With the recommendations that these be permitted as of right in the LI zone, it is important to ensure that the use can function appropriately on the site
- Through consultation with industrial stakeholders and realtors, there was a request to increase the allowable Accessory Retail from the current standards. There was a concern that the limit of GFA for accessory retail for an industrial uses was affecting the ability of business to expand its business in industrial buildings. The current provision states the following for Accessory Retail Use: shall only be permitted in association with uses identified in Table 7.2. Retail that is accessory to permitted use shall be permitted within the same structure and shall not exceed 15% of the gross floor area in the Highway 400 Industrial (EM2) and General Industrial (EM4) Zones to a maximum of 300m² or 25% of the gross floor area in the Business Park (EM1) and Service Industrial (EM3) Zones to a maximum of 300m². This was modified from and increased from the allowable accessory retail under Zoning By-law 85-95, which was limited to 15% of the Gross Floor Area of the building not the individual units. By increasing the allowed accessory retail more traffic would be generated which has the potential of impacting the operations of industrial area. As such, staff are not recommending any further increase to accessory retail uses in industrial areas.

Places of Worship in the EM3 Zone

- 59. Council Resolution 14-G-051 approved on March 3, 2014 stated, in part, the following: "That a public meeting be scheduled to add "Places of Worship" as a permitted use within EM3 zones, as part of the Industrial Use Rationalization Review, for the existing built area of the City of Barrie." Staff understands that the direction of the above resolution is to include "Places of Worship" in the Light Industrial Zone" which as previously discussed in this report is recommended to incorporate both the EM1 and EM3 Zones. Appendix "D" includes Places of Worship as an as-of-right permitted use which can locate in the proposed LI Zone without need for a Zoning By-law Amendment.
- 60. As Council is aware, Places of Worship are not currently permitted "as-of-right" in any industrial zone. In 2012 Council did approve the location of the Connexus Church in an industrial zone subject to conformity with recommended Official Plan policies. Due to potential conformity and setback concerns it is staff's preference to require site specific Zoning Amendment Applications in conjunction with guidance from approved Official Plan policy.

Non Industrial Uses

61. Planning staff feel that there are a few opportunities to consider rezoning small isolated areas to non-industrial uses due to their locations and existing characteristics. These few potential circumstances are being reviewed and recommendations will be provided during the Public Meeting for Council's consideration.

Site Specific Approvals

- 62. During consultations with industrial stakeholders and land developers, it was noted that there are existing properties with uses that are legal non-conforming and others with special provisions for uses that are not currently permitted as-of-right. There was a concern that these uses would not be identified through the industrial rationalization review. At this time, Planning staff are not proposing to remove any of the existing permitted uses from any industrial zones, but rather to expand on what is currently permitted. As a result, a number of uses that are currently permitted by way of special provision are being proposed to be allowed as-of-right. For other uses currently permitted through special provision that are not being proposed to be allowed as-of-right, they would continue to be permitted through the existing special provision.
- 63. Furthermore, any existing legal non-conforming uses would continue to remain as such in accordance with the existing policies of the Zoning By-law, and any illegal uses would continue not to be permitted.

Medicinal Marijuana Facilities

- 64. The Federal Government, which has jurisdiction over the production, distribution and use of medicinal marijuana, has recently published regulations related to allowing medicinal marijuana production facilities subject to local regulations (including Zoning By-laws). Currently the City of Barrie would only permit these facilities in "Agricultural" zones, which may or may not be appropriate zones in which to allow such facilities. The City has received a number of enquiries as to the current zoning permissions regarding Medicinal Marijuana Facilities.
- 65. Due to the recent Federal Regulations and number of enquiries, Planning staff will be conducting further research and review and, will provide recommendations as to any revisions felt necessary to the City's Industrial Land Use Policies and Zoning By-law to provide guidance related to these facilities at the recommended Public Meeting.

ENVIRONMENTAL MATTERS

66. There are no environmental matters related to the recommendation.

ALTERNATIVES

67. There is one alternative available for consideration by General Committee:

Alternative #1

General Committee could not schedule a Public Meeting to address potential changes to the existing permitted uses under Section 7.0 of the Comprehensive Zoning By-law.

This alternative is not recommended as it would not address the comments and concerns that staff have heard from industrial land owners and residents.

FINANCIAL

68. There are no financial implications for the Corporation resulting from the proposed recommendation.

LINKAGE TO 2010-2014 COUNCIL STRATEGIC PLAN

- 69. The recommendations included in this Staff Report support the following goals identified in the 2010-2014 City Council Strategic Plan:
 - ☑ Direct and Manage Economic Growth
 - Strengthen Barrie's Financial Condition
 - Manage Growth and Protect the Environment

Attachments:

Appendix "A" – Ministry of Environment D-6 Guidelines

Appendix "B" – Existing Industrial Land Designation Appendix "C" – Official Plan Industrial Policies

Appendix "D" – Draft Changes to use in Industrial Zones Appendix "E" – Proposed Light Industrial (LI) Zoned Lands Appendix "F" – Proposed Highway Industrial (HI) Zone Lands Appendix "G" – Proposed General Industrial (GI)Zone Lands

Appendix "H" - Proposed Restricted Industrial (RI) Zone Lands

Appendix "I" - Draft Site Specific Official Plan Policies

APPENDIX "A"

Ministry of Environment D-6 Guidelines

The Guideline is used at the time the Zoning By-law is being drafted and also at the time that site specific amendments are being considered. The Guideline defines sensitive land uses as:

- Recreational uses which are deemed by the municipality or provincial agency to be sensitive; and/or
- b. Any building or associated amenity area (i.e. may be indoor or outdoor space) which is not directly associated with the industrial use, where humans or natural environment may be adversely affected by emissions generated by the operation of a nearby industrial facility. For example, the building or amenity area that may be associated with residences, senior citizen homes, schools, day care facilities, hospitals, churches and other similar institutional uses or campgrounds.

The Guideline applies to all types of proposed, planned and/or existing industrial uses that have a point source emission such as noise, vibration, odor and dust. The Guideline provides recommendations for separation distances and influence areas for uses that may be incompatible in order to reduce the potential for negative effects on sensitive land uses. The purpose of the separation distance is that there is sufficient distance between two incompatible uses, so that they can operate without adversely affecting one another. The Guideline also provides two types of influence areas, potential and actual. The Guideline describes potential influence as "areas within which adverse effects may be experienced." Actual influence area is the overall range within which an adverse effect would be, or is experienced on site-specific basis for the particular facility. The potential effect(s) that a proposed use would be emitting include, but are not limited to noise, dust, odour, and vibrations. The Guideline breaks the uses into 3 different class types, and provides separation distances from industrial uses to more sensitive uses.

Class 1 Industrial Facility

Is characterized as small scale, self-contained building which produces/stores a product which is contained in a package and has a low probability of fugitive emissions. Outputs are infrequent, and could be point source or fugitive emissions for any of the following: noise, odor, dust and/or vibration. They are daytime operations only, with infrequent movement of products and/or heavy trucks and no outside storage. Fugitive emissions are defined as reasonably expected/predictable contaminant occurrences associated with normal operational practices and procedures (e.g. materials handling or outdoor storage) of industrial facilities, which are generally different to practically control at the source (i.e. not from stacks or vents). These emissions include odour, noise, vibration and particulate such as dust. Emissions from a breakdown are not considered 'fugitive', but would be covered under the Certificate of Approval contingency plan, or are considered to be a 'spill'. The Guidelines recommends a 20 metre separation from sensitive land uses and which would have a potential influence area of 70 metres.

This type of industrial facility would include outputs of noise that are not audible off the property, and there would be no ground borne vibrations. This is due to the operations being located solely within a self-contained building. Examples could include electronics manufacturing and repair, beverage bottling, auto parts supply, packaging, and crafting services.

Class 2 Industrial Facility

This type of industrial facility would include medium scale processing and manufacturing with outdoor storage of waste and materials (i.e. it has an open process) and/or there are periodic outputs of minor annoyance. There are occasional outputs of either point source or fugitive emissions for any of the following: noise, odor, dust and/or vibration and low probability of fugitive emissions. Shift operations are

permitted and there is frequent movement of products and/or heavy trucks during daytime hours. The Guideline recommends a 70 metre separation from sensitive land uses and would include a potential influence area of 300 metres.

The Class 2 industrial facility would include sound that is occasionally heard off the property, and outdoor storage is permitted with periodic outputs of minor annoyance. Some of the possible uses that would be classified as a Class 2 are magazine printing, paint spray booths, electrical production manufacturing, manufacturing of dairy products, dry cleaning services and feed packing plants.

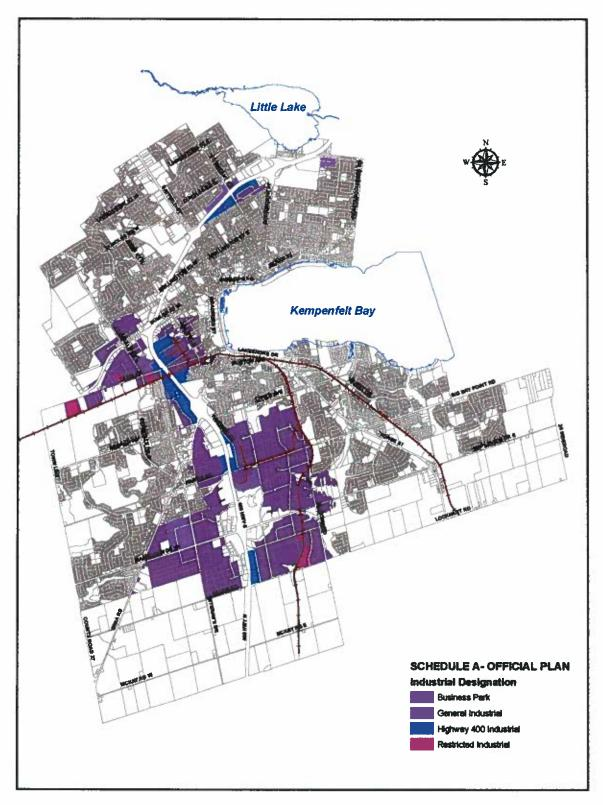
Class 3 Industrial Facility

Means a place of business for large scale manufacturing or processing, characterized by: large physical size, outside storage of raw and finished products, large production volumes and continuous movement of products and employees during daily shift operations. It has frequent outputs of major annoyance and there is high probability of fugitive emissions. The recommended separation distance to sensitive land uses would be 300 metres and has a potential influence area of 1,000 metres.

Class 3 industrial facilities are typically more intensive of all the industrial uses, and have frequent sound outputs that are noticeable off the property, and persistent emission of dust and odour. Some examples of the type of industry in this Class are the manufacturing of paint and varnish, organic chemicals manufacturing, breweries, solvent recovery plants, soaps and detergent manufacturing and metal manufacturing.

APPENDIX "B"

Existing Industrial Land Designation



APPENDIX "C"

Official Plan Industrial Policies

The <u>General Industrial designation</u> allows for a wide range of uses, which mostly includes manufacturing, processing, servicing, storage of goods and raw material, industrial warehousing and other similar uses. There are other non-industrial uses permitted such as restaurants (as part of multi-tenant buildings), service stores, accessory retail and accessory employee uses, all of which are intended to support the primary industrial uses. Automotive sales establishments may be permitted on a site specific basis. The General Industrial designation forms 83.2% (1,058.7 hectares) of all industrial designated lands and are generally located in the central and southerly limits areas of the City.

The <u>Business Park designation</u> is meant to provide a "campus like" setting, which is intended to attract corporate administration offices, business and professional uses, research facilities and high technology manufacturing or assembly operations. Ancillary or accessory uses to the primary business park uses include office and business service establishments, day care facilities, convenience stores, banks, restaurants and hotels/motels. These secondary uses are intended to support the primary Business Park uses and are not to be located in self standing buildings or on small land parcels. The Business Park designation is subject to site plan control, which maintains a high level of standards in building design and landscaping. This designation encompasses 6.4% (82.0 hectares) of all industrial designation lands and is generally located in the southerly and northerly portions of the City.

The <u>Highway 400 Industrial designation</u>, much like the Business Park designation, is intended to be used for prestige industrial and office based uses. However, as these lands are located along the Highway 400 corridor, there is a more restrictive list of industrial uses. Uses such as outdoor storage are not permitted, and development is subject to site plan control, which is meant to ensure that the lands are developed to a high level of design. The Highway 400 designation includes approximately 8.8 % (112.1 hectares) of the designated industrial land base, which forms the second biggest industrial designation next to General Industrial.

The <u>Restricted Industrial designation</u> only permits those uses that are considered to be potentially harmful and/or offensive and are only permitted on a site specific basis by amendment to the Official Plan. The uses that are permitted within this designation must not be located a minimum of 300 metres from a Future Urban Area or a sensitive land use. The uses within this designation are generally located together, which is intended to minimize impact on the surrounding non-industrial uses. The Restricted Industrial designation accounts for 1.4 % (17.9 hectares) of the industrial land area.

The <u>Extractive Industrial designation</u> permits wayside pits and quarries, portable asphalt plants and portable concrete plants used on public authority contracts. While there is currently no lands with the City that are within this designation, the City provides for the opportunity for extractive operations to be located within the Extractive Industrial designation.

APPENDIX "D"

Draft Changes to use in Industrial Zones

Currently only permitted in the existing Service Industrial (EM3) Zone

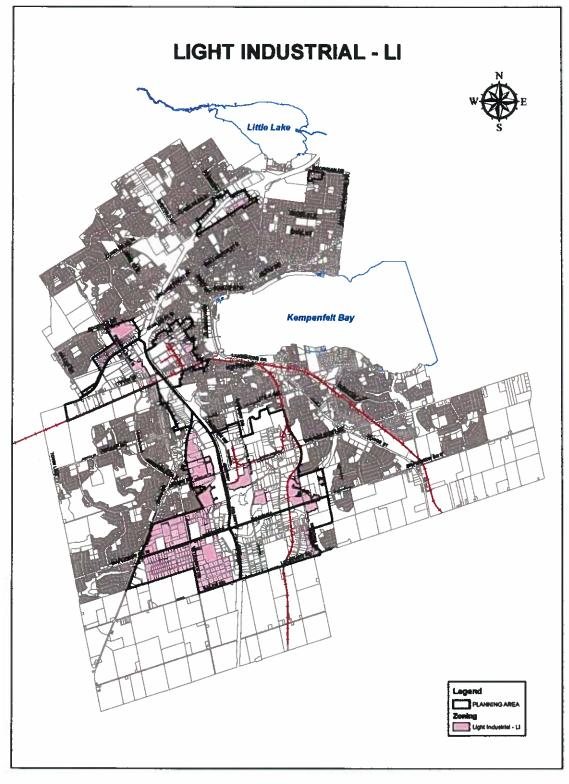
Proposed new use in the Zone

	Table 7.2		2013年最初	PACE NAME OF
	Zones			
Uses	Light Industrial (LI) (Formally EM1 and EM3 Zones)	Highway Industrial (HI) (Formally EM2)	General Industrial (GI) (Formally EM4)	Restricted Industrial (RI) (Formally EM5)
Industrial Uses			Applies polices.	
Abattoir				X
Animal Shelter	X		X	
Bakery	Х	X	X	
Concrete Product Manufacturing	1903.001.000	22.3475	X	
Concrete Ready Mix Plant	886			X
Excavation and Processing of Mineral Aggregate Resources				x
Foundry	E		X	Х
Manufacturing and Processing in Wholly Enclosed Buildings	x	х	х	х
Manufacturing, Refining, or Rendering of Noxious Products				х
Material Recovery Facility			X ⁽¹⁾	X ⁽¹⁾
Outdoor Storage			Х	X
Outdoor Storage of Sand, Gravel, Stone, Soil or Salt				X
Printing and Publishing	Х	X	X	
Rail Transfer Facility	Х	Х	X	
Recyclable Materials Transfer Station			X ⁽¹⁾	X ⁽¹⁾
Recycling Facility Concrete And/Or Asphalt				х
Rental Store Excluding Video and Electronic Rentals	Х		х	
Research/Development Facility	Х	X	X	
Self Storage	S 1940 - 1940 - 19		X	
Truck Terminal			X	
Warehousing in wholly enclosed buildings excluding self storage	Х	х	х	
Wholesale Establishment	Х	Х	X	0.00
Accessory Employee Use	Х	Х	X	Х
Accessory Retail	X	X	X	
Adult Entertainment Parlour			X	
Assembly Hall	X	Х		
Automotive Repair Establishment	Х		X	
Bank	X	X		

		(As part of a multi- tenant building)		
Building Supply Centre	Х		Х	
Car Wash	Х		Х	
Conference Centre	Х	X		
Custom Workshop	X		Х	
Data Processing Centre	Х	Х	Х	
Drive Through Facility	X	X	Х	
Dry Cleaning Establishment	Х		Х	
Fitness or Health Club	Х			
Golf Driving Range (outdoor)			X	
Hotel, Motel	X	Х		
Miniature Golf (outdoor)	X			
Nursery or Garden Supply Centre	Х		Х	
Office	X	Х	X	
Office, Medical	Х	X		
Outdoor Display and Sales Area	X		Х	
Photography Studio	Х			
Recreational Establishment	Х			
Restaurant as part of multi-tenant building	х	х	Х	
Service Store	Х		X	
Trade Centre	Х	Х		
Transmission Establishment, Cellular and Electronic			Х	х
Veterinary Clinic	Х	·	Х	
Heavy Equipment Dealer			Х	
Kennel			X	
Kennel in wholly enclosed buildings	х			
Commercial School	Х			
Day Nursery	Х			
Industrial School	X		Х	
Place of Worship	x			
Private Academy, Philanthropic or Religious School	х			
Funeral Service Provider	X	3//60		
Private Club	X			

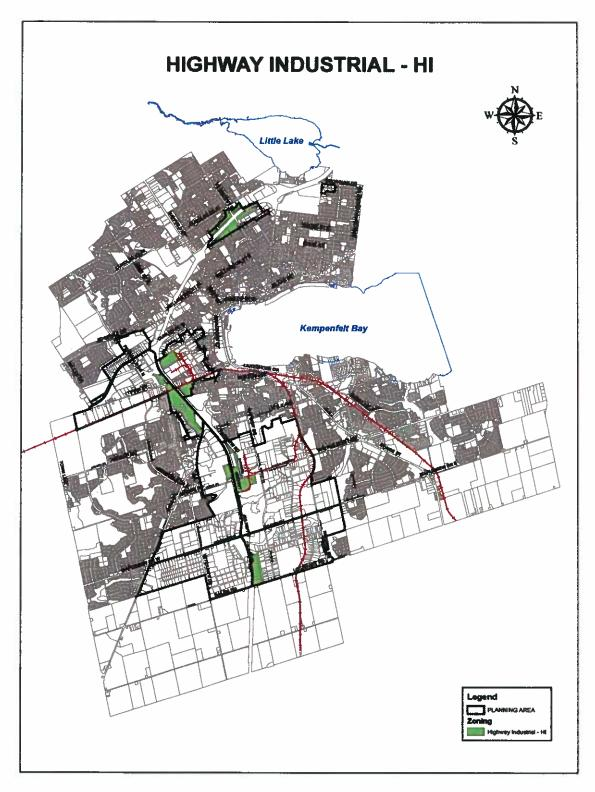
APPENDIX "E"

Proposed Light Industrial (LI) Zoned Lands



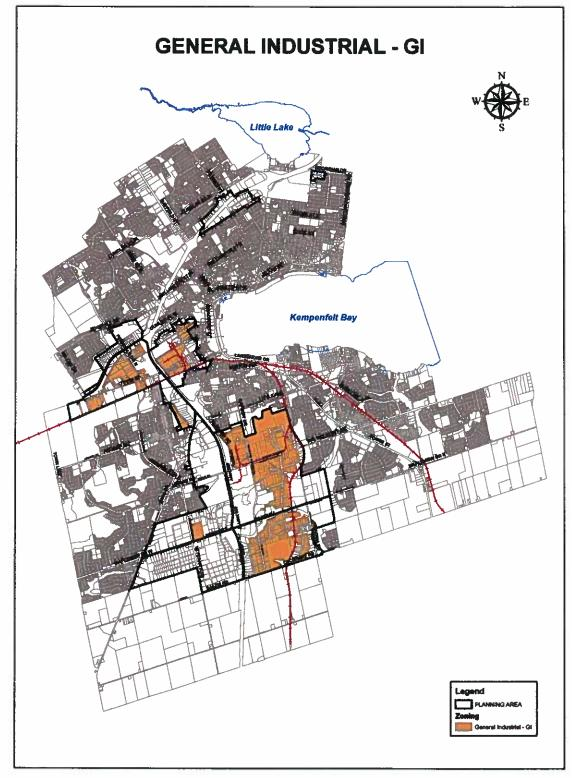
APPENDIX "F"

<u>Proposed Highway Industrial (HI) Zone Lands</u>



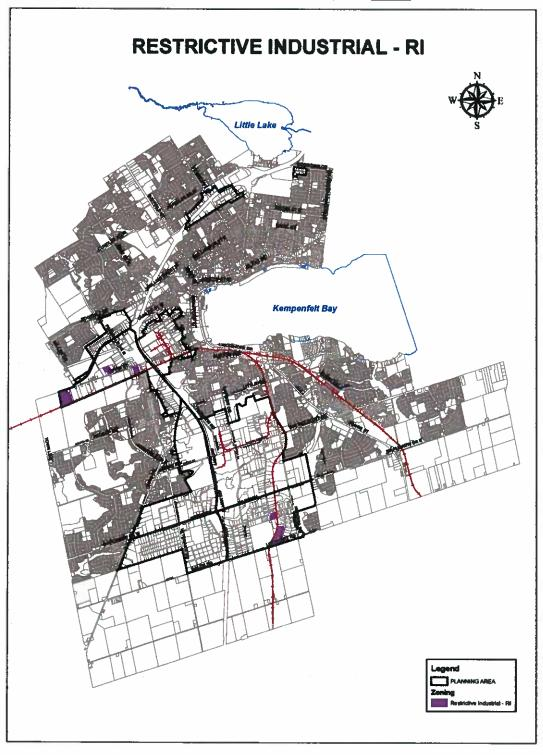
APPENDIX "G"

Proposed General Industrial (GI) Zone Lands



APPENDIX "H"

Proposed Restricted Industrial (RI) Zone Lands



APPENDIX "I"

Draft Site Specific Official Plan Policies

Planning staff are recommending that sensitive land uses such as Places of Worship, Day Nurseries, and Private Academy be considered for a site specific Zoning By-law Amendment within the Light Industrial (LI) Zone, subject to conforming to the following Official Plan policies. These policies would include the following:

- a) That the property on which the use is to be located shall be zoned Light Industrial (LI).
- b) That the use is compatible with surrounding planned and existing uses.
- c) That the use shall not be located on lands directly serviced by rail.
- d) The property subject to an application shall be located 400 metres away from an existing major industrial use unless a lesser distance can be supported by an analysis in accordance with MOE D1 and D6 Guidelines.
- e) That the size of the parcel of land or building to be used is appropriate for the proposed use and in no case shall the use be located on a site larger than 2.0 hectares.
- f) Any buildings constructed to accommodate the use shall be consistent with the built form and design of the industrial area in which it is located.
- g) That services such as water, sewage disposal, and roads are sufficient.
- h) That items such as noise, fumes, smoke, dust, odours, lighting and traffic generating capacity be considered to ensure that the presence of the proposed use will not be detrimental in regard to neighbouring uses within the industrial area or the wider community.
- i) That the owner enter into an Agreement with the City of Barrie, that they and/or their tenants will not make or file any complaints, deputations and/or appeals with the City and/or property/business owners as they relate to the noise, emissions, lighting and/or traffic that are generated by the surrounding industrial and/or commercial uses.
- j) That the owner enter into Development Agreement with the City, if required, to establish suitable site design requirements in regard to items including but not limited to setbacks, lot coverage, parking, access, landscaping, screening and buffering for those areas that are not subject to Site Plan Control or addressed through the Zoning By-law.

The above criteria would serve as a template for consideration of future applications, if received, to permit Places of Worship, Day Nurseries, and Private Academy Philanthropic or Religious School within industrial areas.

MINUTES OF THE GENERAL COMMITTEE PUBLIC MEETING



City Clerk's Office COUNCIL DIRECTION MEMORANDUM

TO:

Director of Planning Services - note

FROM:

Dawn McAlpine, City Clerk

DATE APPROVED

BY COUNCIL:

June 2, 2014

14-G-141

APPLICATION FOR AN OFFICIAL PLAN AMENDMENT AND ZONING BY-LAW AMENDMENT - REVIEW OF THE INDUSTRIAL POLICIES OF THE OFFICIAL PLAN AND PROVISIONS OF THE ZONING BY-LAW, INCLUDING SECTION 3.0 "DEFINITIONS" OF THE COMPREHENSIVE ZONING BY-LAW, THE EXISTING INDUSTRIAL ZONE CATEGORIES, AND ASSOCIATED MAPPING, AND THE EXISTING SITE PLAN CONTROL AREAS - CITY OF BARRIE (FILE: D14-1574)

Mr. Steve Farquharson, Development Planner advised that the purpose of the public meeting is to present an application for amendments in the Official Plan related to Industrial policies and Zoning By-law provisions. Mr. Farquharson discussed the background associated with the previous reviews of the industrial sections of the Zoning By-law. He provided details concerning the methodology and findings, as well as consultations undertaken as part of the review. He provided a chart comparing existing and proposed zoning categories. Mr. Farquharson outlined the proposed changes to the permitted uses within each of the zoning categories.

Mr. Farquharson displayed maps illustrating the proposed lands to be zoned in each category, a map of all the proposed changes and a map of the impacted lands. He explained the definitions proposed to be added and amended in the Zoning By-law. Mr. Farquharson detailed related items that have been considered as part of the review process. In closing, Mr. Farquharson discussed next steps in the process.

PUBLIC COMMENTS

1. Mr. Ray Duhamel of the Jones Consulting Group on behalf of the Fernbrook Companies thanked staff for the open process, meeting with him regarding the proposed amendments and for the positive discussions about industrial development in Barrie. He indicated that the proposed amendments provide a good framework for development of industrial lands and would eliminate the segregation of certain uses in certain areas. He also noted that Fernbrook is pleased that staff are not recommending site plan control approval for all industrial parcels. Mr. Duhamel also indicated that Fernbrook supports the inclusion of the additional uses proposed to be permitted within the new Light Industrial Zone.

Mr. Duhamel discussed his client's concerns regarding the proposed

amendments including the zoning changes in the area of Saunders Road and Bayview Drive, noting that properties owned by Fernbrook are proposed for conversion to General Industrial rather than the Light Industrial with fewer service based uses permitted. He requested staff to reconsider this change.

Mr. Duhamel also observed that lands owned by Fernbrook on King Street are currently zoned Service Industrial (EM3) with special provisions restricting certain uses including banks and recreational establishments only for the lands owned by Fernbrook. He requested that staff consider removal of this special provision as part of the review.

Mr. Duhamel indicated that Fernbrook supports the current practice of permitting sensitive land uses including commercial schools and day nurseries as of right in the Service Industrial Zone, as well as the proposed additional uses such as places of worship, but does not support the need to rezone lands on a site-specific basis to accommodate the proposed uses. He feels that the proposed amendments would represent a more restrictive list of permitted uses as well as impact timing and costs associated with projects due to the requirement for rezoning applications. In closing, Mr. Duhamel advised that he is available to meet with staff to discuss Fernbrook's concerns further.

- 2. Ms. Tara Stamp of Peaceful Transitions advised that Peaceful Transitions is an alternative funeral service provider to the traditional funeral homes. Their services allow families to celebrate a life in the way they choose. She thanked staff for recognizing this type of facility and including provision for this use in the proposed policy changes.
- 3. Mr. Chuck Harris, 121 Victoria Street requested that consideration be given to amendments specifically when industrial zoned areas are adjacent to single family residential areas as follows:
- provision of a 50% landscape frontage when industrial and residential uses share the same roadway:
- any new industrial construction be restricted to a maximum height of 9 metres if it is to be located within 200 metres of a residential area;
- telecommunication towers be required to have the identical setbacks from single family zoning as in other areas in the City.

Mr. Harris also noted that Places of Worship in industrial areas and adjacent to single family residential areas would operate at different times than industry and he noted that he would like to see setback requirements for Places of Worship.

Members of General Committee asked a number of questions of City staff and received responses.

WRITTEN CORRESPONDENCE

- 1. Correspondence received from IBM Canada Ltd., dated May 9, 2014.
- Correspondence received from Walter Cardiff, dated May 16, 2014.
- 3. Correspondence received from Aird and Berlis on behalf of IBM Canada

Ltd., dated May 26, 2014.

- 4. Correspondence received from Mitchinson Planning & Development Consultants Inc., on behalf of BIN Management, dated May 26, 2014.
- 5. Correspondence received from Mr. Chuck Harris, dated May 26, 2014.
- 6. Correspondence received from the Jones Consulting Group Ltd., on behalf of Fernbrook, dated May 26, 2014.

STAFF REPORT



STAFF REPORT PLN023-14

September 8, 2014

Page: 32 File: D14-IND Pending # P94/04 # P12/14

TO:

GENERAL COMMITTEE

SUBJECT:

PERMITTED USES WITHIN INDUSTRIAL SECTION (7.0) OF THE

CITY'S COMPREHENSIVE ZONING BY-LAW 2009-141

PREPARED BY AND KEY

CONTACT:

S. FARQUHARSON, B.URPL, M.C.I.P., R.P.P.,

DEVELOPMENT PLANNER. EXT. #4478

SUBMITTED BY:

S. NAYLOR, MES, M.C.I.P., R.P.P., DIRECTOR OF PLANNING

GENERAL MANAGER

APPROVAL:

R. FORWARD, MBA, M.Sc., P. ENG.

GENERAL MANAGER OF INFRASTRUCTURE & GROWTH

MANAGEMENT

CHIEF ADMINISTRATIVE OFFICER APPROVAL:

C. LADD, CHIEF ADMINISTRATIVE OFFICER

RECOMMENDED MOTION

- 2. That Section 7.2.1 and Table 7.2 of Comprehensive Zoning By-law 2009-141 be repealed and replaced with the amended table of permitted uses as illustrated in Appendix A of Staff Report PLN023-14.
- That the Zoning Map of Comprehensive Zoning By-law 2009-141 be amended as illustrated in Appendix B
- 4. That the Zoning By-law Amendment for revisions to Section 3.0 "Definitions" of the Comprehensive Zoning By-law 2009-141 as outlined in Appendix C of Staff Report PLN023-14, be approved.
- 5. That the Zoning By-law Amendment for revisions and amendments to Section 4.11 "Outdoor Storage Standards" of the Comprehensive Zoning By-law 2009-141 as outlined in Appendix D of Staff Report PLN023-14, be approved.
- 6. That the Zoning By-law Amendment for revisions and amendments to Section 7.2.2 Accessory Retail Uses" of the Comprehensive Zoning By-law 2009-141 as outlined in Appendix E of Staff Report PLN023-14, be approved.
- 7. That Subsection 3 of Site Plan Control By-law 99-312 be amended to read as follows:
 - a. "That all properties that are zoned Restricted Industrial (RI) and Business Park (BP) be and they are hereby designated as site plan control areas."
- 8. That pursuant to Section 34 (17) of the Planning Act, no further public notification is required for the passing of this By-law.

PURPOSE & BACKGROUND

Purpose

70. The purpose of this Staff Report is to outline comments and concerns which were expressed by industrial stakeholders during, and subsequent to, the Public Meeting held to consider revisions to the City's Official Plan and Comprehensive Zoning By-law, and to the City's Site Plan Control By-law, related primarily to permitted uses within industrial zones, and fencing requirements for accessory open storage, and to consider the conversion of selected industrial properties to commercial zoning.

Background

- 71. Report PLN011-14 was previously presented to General Committee on March 31, 2014, and outlined proposed revisions to the City's primary planning documents, and Site Plan Control Bylaw, in relation to industrial uses. This Report was the basis for a Public Meeting held on May 26th, 2014.
- 72. During the Public Meeting a total of three verbal and six written comments were received from the public. Since the holding of the Public Meeting additional correspondence has been received, which have been placed in the Councillors Lounge for review. In addition further meetings were held with stakeholders to discuss the comments expressed concerning the proposed changes.
- 73. This Report will focus on outlining the concerns expressed and how they have been addressed by Staff. The Report will also provide further details regarding proposed definitions and uses which were generally outlined in Report PLN011-14.

ADDITIONAL INFORMATION - INDUSTRIAL USES

Business Park Uses

74. Through Staff Report PLN011-14 Staff was recommending the combining of all of the EM1-Business Park Zones with the EM3-Service Industrial Zones to form a new Light Industrial (LI) Zone. Upon receiving internal comments regarding this recommendation, Staff is now recommending that 3 out of the 5 EM1 areas be maintained and reclassified as Business Park Zone (BP), while the remaining two areas be reclassified to Highway Industrial (HI) and Light Industrial (LI).

Private Academy, Philanthropic or Religious School

- 75. Planning Staff were originally considering allowing this use in the Light Industrial (LI) zone and amending the definition to eliminate reference to Philanthropic and Religious School. These types of uses have previously located within the industrial area only by way of Special Provision or Temporary use By-law. Staff have reviewed this use and have determined that these uses should not be permitted as-of-right within the industrial zones as they may not be compatible with the surrounding area and function appropriately on the site. It was also determined that the existing definition within the Zoning By-law should not be amended.
- 76. The following items were discussed generally in Report PLN011-14 and are included with a more fulsome discussion/review below:

Medical Marihuana Production Facility

77. In June 2013, Health Canada released the new Marihuana for Medical Purposes Regulations (MMPR), which replaced the existing Marihuana Medical Access Program (MMAP). The MMPR

was established in order to provide additional regulations to address concerns such as: permitting medical marihuana production within private dwellings; risk of fires; health risks from potential water damage and mould growth; and the lack of a requirement to disclose the intent to produce to local authorities. The new MMPR policies came into effect on April 1, 2014. The MMPR is administered entirely by the Federal Government and compliance with the MMPR is enforced by Health Canada inspectors. In addition to compliance with the stipulated regulations, licensed producers must also comply with all other applicable federal, provincial and local regulations including local Zoning By-laws, the Building Code and the Fire Code. Applicants are required to notify local authorities of their intent to apply to Health Canada for a license, which is meant to ensure that local authorities are aware of the proposed site location. Licensed producers can be authorized to grow, process, sell, ship, deliver, transport, destroy, produce, export and/or import marihuana for medical purposes as part of the MMPR. Producers are required as part of the approval from Health Canada to adhere to requirements regarding:

- a) Providing notification to municipalities, local police and fire authorities of the intent to make application to Health Canada for a license under the MMPR;
- b) Security clearances and staffing;
- c) Disclosure of the specific activities to be undertaken in the Production Facility (i.e. growing, testing, shipping, destruction), and to notify the Municipality and other authorities of any change to these activities;
- d) Site surveillance and security measures (video camera, fencing, etc); and
- e) Record keeping
- 78. As previously indicated in Report PLN011-14, there has been interest within the development industry to locate Medical Marihuana Production Facilities within the City of Barrie. As such, it is important for the City to have specific zoning regulations in place to dictate the manner in which these facilities can occur. Under the current Zoning By-law, these Facilities are interpreted as being permitted only within an Agricultural Zone as the use involves the growing of a product. Agricultural Zones are generally in close proximity to residentially designated and zoned areas.
- 79. Staff are recommending that these Facilities be considered as a permitted use exclusively within the "General Industrial Zone (GI)" and defined as:

"Medical Marihuana Production Facility shall mean the use of a stand-alone wholly enclosed building(s) or structure(s) to possess, produce, ship, deliver, transport, test or destroy medical marihuana or cannabis authorized by a license issued by the federal Minister of Health, pursuant to the Marihuana for Medical Purposes Regulations."

80. The above proposed definition would allow for this use to be clearly identified in the Zoning Bylaw as a permitted use within the General Industrial Zone, which is the zone that has other industries of a similar nature and are generally not in close proximity to residential or other sensitive use areas.

Definitions

As part of the review of Industrial zones the need for, or revision to, how permitted uses are defined by the Zoning By-law was also conducted and is further outlined in Appendix "C". As a result the following additional definitions, or changes (as highlighted) to existing ones, are proposed:

82. "Funeral Service Provider" is to provide a distinction between existing "full-service" Funeral Home Establishments and the emerging trend of facilities providing some selected services. One main difference between the two uses is that a Funeral Service Provider would not be open to the general public for purpose of performing rites and ceremonies (i.e. wakes, celebration of life) as the use could be located within an industrial mall which would have limited parking, and could impact the vehicular movement of industrial goods within the area. The proposed definition of the use would be as follows:

"Funeral Service Provider shall mean a wholly enclosed building for the purpose of furnishing funeral services to the public and may include facilities for the preparation of the human body for internment or cremation, and may include facilities for cremation, but shall not include ceremonies such as celebrations of life or wakes."

83. The definition of "Manufacturing and Processing" is proposed to be revised to ensure that all of the appropriate uses are properly captured within the definition. There are currently certain uses that could be argued fall within the current definition, but were never intended to be located in general industrial zones. Examples include material recover facilities and concrete plants which are intended to locate in the Restricted Industrial Zone. In addition, specific reference is made to "hydroponic" uses that would permit the growing of plants within an industrial building should it become economically feasible. The following revised definition is being proposed:

"Manufacturing and Processing shall mean a wholly enclosed building in which the process of producing or assembling a product by hand or mechanical power and machinery is carried on. Such facilities may also sort and separate materials, and may include hydroponic uses, but shall not include a material recovery facility, concrete ready mix plant, excavation and processing of mineral aggregate resources, manufacturing/ rendering or refining of noxious products, a recycling facility for concrete and/or asphalt, and a medical marihuana production facility".

84. The current definition of "Warehouse" is too general and broad, and does not properly reflect some uses that were intended to be classified as warehouse use. By expanding the existing definition to include the "distribution of warehoused goods/material for the purpose of delivering or transporting" it would allow for the inclusion of intended uses such as large scale mail courier services. The proposed revised definition is:

"Warehouse shall mean a wholly enclosed building used for the storage of goods or materials and may include distribution of warehoused goods/materials for the purpose of delivering or transporting. Warehouse shall not include a truck terminal use."

Outdoor Storage

- Staff was requested by General Committee at the Public Meeting to review the "Highway Industrial (HI) Zone" to determine if "Outside Storage" should be permitted as-of-right, subject to specific setbacks and screening requirements. Lands that are adjacent to Highway 400 are attractive to businesses and industry wishing to locate in Barrie, and since these lands often provide the first impression of the City of Barrie, it is important to ensure that high design standards are maintained. Staff has reviewed the HI zone and is recommending that outside storage be permitted subject to appropriate screening, and only within the side yards. Outside storage must also not affect any access to parking that may be located in the front yard (along Highway 400). Staff are recommending that Section 4.11 of the Zoning By-law "Outdoor Storage Standards" be revised to include the following revisions/additions to the existing standards, which are further detailed in Appendix "D" of this report.
- 86. The following provisions are recommended to be added as new standards to the existing outdoor storage policies of the Zoning By-law which will provide increased design standards along Highway 400:

Outdoor Storage Adjacent to Highway 400

To ensure that the frontage along Highway 400 is maintained as a prestige location for industrial users to locate, Outdoor storage shall only be permitted in the interior side yard and not located within any required setbacks. The proposed outdoor storage will be properly screened by the main building from the Highway 400 frontage. By restricting Outdoor Storage use to only the interior side yards, and requiring increased screening by the main building on the site, it is expected that outdoor storage will not impact the design standards for the Highway 400 corridor, nor will it restrict the site's ability to accommodate parking and truck movements along the highway frontage.

87. In addition to the standards being established for the Highway Industrial Zone, Planning Staff are recommending provisions be included to address lot coverage and lot area. The intent is that these provisions would apply to all Industrial zones that permit outdoor storage. These additional standards are further explained below:

Lot Coverage and Lot Area

By establishing a limit on the lot coverage and lot area of outdoor storage in the industrial areas, it would ensure that these areas are being used for outdoor storage purposes only and does not include an outdoor display and sales area. This will help ensure that the industrial uses remain the primary use of the lot, and would prevent retail type uses from locating in industrial areas. In order for this to be achieved and that retail uses do not erode the industrial base, outdoor storage for a permitted use shall not exceed thirty (30%) of the lot area. Also, outdoor storage is not permitted on any lot unless there is an existing building with a gross floor area of at least 550 square metres.

88. In addition to the existing fencing provisions of the outdoor storage, Staff are recommending that additional standards be established to further provide enhancements to the screening of the use. The additional design standards are highlights below, which are to be incorporated into the existing zoning.

Revised Outdoor Storage Fencing

Any permitted outdoor storage or outdoor storage use which adjoins a street or a lot in any zone other than the zone in which the outdoor storage is located shall be screened from view from the street or lot through the erection and maintenance of stone or masonry wall or chain link fence and appropriate landscaping screen and no such enclosure shall be less than two (2) metres in height. The fence shall maintain the same setback as required for the outdoor storage. Where the height of the outside storage

Existing Special Provisions and legal non conforming uses

- 89. During consultations with industrial stakeholders and land developers, concerns were expressed that uses previously approved through a site-specific Zoning By-law Amendment could potentially be removed as permitted uses as a result of this Review. This is not the case as all uses that have been specifically approved for a property will remain permitted either as-of-right or through Special Provision. In addition, if a use has previously been removed from the as-of-right permitted uses but ends up being permitted as a result of the Review, Staff have included it as a permitted use unless there was clear indication as to why it was not permitted and those circumstances still exist.
- 90. Furthermore, any existing legal non-conforming uses would continue to remain as legal non-conforming uses in accordance with the existing provisions of the Zoning By-law, unless those uses are permitted as-of-right as an outcome of this Report's recommendations.

Total Number of Affected Properties

91. During the Public Meeting members of General Committee requested clarification as to how many properties would ultimately be affected by the proposed changes. The City has a total of approximately 1,030 properties that are currently zoned industrial, with the majority of those lands currently in the General Industrial Zone. As a result of the industrial review approximately 467 (46%) of these are being affected, either through additional uses being added or reclassification to another industrial zone or non-industrial zone. The proposed new mapping for each of the zones is referenced in Appendix "B" of this report, which shows what lands the proposed new zoning classification for the industrial areas..

RESPONSE TO COMMENTS RECEIVED DURING/AFTER PUBLIC MEETING

- 92. A comment was received requesting Staff to have consideration to industrial zones/uses when they are adjacent to residential uses. It was suggested that standards be established for landscaping requirements when industrial uses are located on the same road as residential uses. and that the maximum height be restricted to 9.0 metres. Currently the Zoning By-law requires that 50% of the front yard of any lot within the Business Park zone be landscaped. The intent of this requirement is to provide a "campus like" setting, which includes a higher level of design for not only the structures, but also the landscaping. Generally the industrial buildings are located further away from the public roadway with the intent of locating parking for customers and employees in the front of the building. If this requirement was included for "traditional" industrial uses, parking would have to be located in the side and rear yards which typically are where loading areas are located. Staff believe that the current provisions related to required front vard setbacks, as well as the location of parking areas in front of the building, will provide a separation from the industrial use to the roadway. There was also a request for Staff to restrict the height of buildings to 9.0 metres within 200 metres of a residential zone. The existing provisions of the Zoning By-law currently restrict the height of industrial buildings to 9.0 metres (with cranes, conveying equipment and incidental equipment for manufacturing and processing being exempt) when they abut a Residential Zone. It is the opinion of staff that this provides a sufficient transition to surrounding residential areas while at the same time protecting operations of the existing industrial uses. Generally industrial areas are located on the outer edges of residential areas and the inclusion of a 200 metres height restriction would generally impact industrial uses from further expansion.
- 93. Also expressed at the Public Meeting was that consideration be given to establishing setbacks for telecommunication towers located in industrial zones from adjacent residential zones. The existing *Protocol for Consideration of Telecommunication Facilities* as adopted by City Council on August 27, 2012 requires that any new antenna systems, including masts, towers or other antenna-supporting structure, with a height of 15 metres or greater above ground level in the Industrial designation, be setback 120 metres from any designated Residential lands. This request, therefore, is presently being addressed by the Protocol.
- 94. Staff received a request to consider allowing self storage as a permitted use within the proposed Light Industrial Zone. This use was reviewed against the criteria that were outlined in PLN011-14 to determine if it would be appropriate and compatible with the allowable uses of the LI zone. It was through this review and discussion that Staff agrees that self storage uses could be considered a quasi-commercial use and would generate a minimal amount of traffic, and therefore would be appropriate in the LI zone. It is therefore the recommendation of Staff that "Self Storage" uses be permitted within the LI zone.
- 95. The Highway Industrial Zone has generated the most discussion with members of the public as there was a consistent comment that, even with the proposed additions, the HI Zone uses are still limited and should be expanded. The following uses have been requested to be permitted to the HI zone as of right uses:

- a) Self Storage
- b) Fitness or Health Club
- c) Recreational Establishment
- d) Veterinary Clinic
- e) Kennel in wholly enclosed buildings
- f) Industrial School
- 96. Staff previously considered these uses in the preparation of the Staff Report PLN011-14, which resulted in the determination that these uses do not require Highway 400 exposure and can be located in either the Light or General Industrial Zone. After additional consideration Staff maintain the belief that protecting the Highway 400 corridor for uses that rely upon highway visibility is very important, and uses which are destination oriented, can locate in other industrial and/or commercial zones, and are more commercial in nature should be encouraged to locate in other zones. Therefore, Staff are not recommending that the above uses be added to the HI zone.

General Industrial Zone

97. Planning Staff have received a request from an industrial land owner to consider allowing commercial schools and recreational establishments as permitted uses within General Industrial Zones. The General Industrial (GI) Zone accounts for the largest amount of lands within the City's industrial land inventory, and many of the uses within this zone are traditional industrial uses which include manufacturing, processing and warehousing. Permitting commercial based uses such as recreational establishments and commercial schools, in Staff's opinion would generate more non-industrial type traffic to areas which rely on connections to major transportation routes for efficient and timely movement of products and goods. Due to this reason, it is not recommended that commercial uses such as those requested be permitted within the GI Zone.

Increasing Accessory Retail

- 98. In meeting with Industrial landowners it was suggested to Staff that consideration be made to increasing the allowable accessory retail for industrial uses that are located along arterial roadways. While Staff reviewed these standards as part of Report PLN011-14, which concluded that no increase the accessory retail component in the industrial zones should occur, with the main concern being the additional traffic that retail uses would generate in the industrial areas. After further discussion with industrial landowners Staff agrees that an increase to the amount of allowable accessory retail space maybe appropriate in certain areas. Therefore it is recommended that lands within the Light Industrial Zone that have frontage onto an arterial road (as identified on Schedule D of the Official Plan) be permitted to have a maximum of 35% of the gross floor area used for accessory retail use. The LI zone is meant to provide a transition from the more traditional industrial uses of the GI zone, to more quasi-commercial and non-industrial uses. By restricting the increase of accessory retail to those lands that abut arterial roads within the LI zone, it will assist in addressing the concerns of the landowners and provide more flexibility to the retail aspect of the allowable uses. The existing and the proposed standards are further detailed in Appendix "E" of this report.
- 99. Staff is of the opinion that an increase in accessory retail in all zones would not be appropriate as it would impact the truck movements of the industrial uses by an increase in passenger vehicular for those areas, which are typically located on local roads. Therefore it is the opinion of Planning Staff that an increase in accessory retail not be included in the Business Park, General Industrial

and Restricted Industrial and those lands within the Light Industrial that are not located on an arterial road.

100. The proposed Accessory Retail Uses provision of the Zoning By-law would be revised to state the following:

"Accessory retail uses shall only be permitted in association with uses identified in Table 7.2. Retail that is accessory to a permitted use shall only be permitted within the same structure and shall not exceed 15% of the gross floor area in the Highway Industrial (HI) and General Industrial (GI) Zones to a maximum of $300m^2$ or 25% of the gross floor area in the Business Park (BP) and Light Industrial (LI) Zones. Those lands that are zoned Light Industrial and abut an arterial road as identified on Schedule D of the Official Plan shall be permitted up to a maximum of 35% of gross floor area for accessory retail uses."

Rezoning Lands to non-industrial uses

- 101. As identified at the Public Meeting staff identified 21 properties to be rezoned from Industrial to General Commercial. Staff has had discussions regarding these properties with landowners and has amended the number of properties being recommended to be rezoned to General Commercial to 13 properties, which is shown in Appendix "B" of this report. In determining what lands could be considered to be rezoned to non-industrial uses, Staff used a set of criteria including type of roadway, proximity to the existing industrial base, the existing uses on the site and surrounding area. It was determined that that there are a few opportunities to consider rezoning small isolated areas to non-industrial uses due to their locations and existing characteristics.
- 102. Planning Staff also received comments from a local manufacturer who expressed concerns with the proposed changes in the Anne Street area. This area was proposed initially through Report PLN011-14 to rezone lands to Light Industrial and General Commercial. Planning Staff reviewed the area and determined that it should maintain the existing allowable uses mainly in the General Industrial zone. This would ensure that the area would be protected and that the existing industry in the area can continue its normal operations without being impact by non industrial type uses.

Conclusions

- 103. The review of the Industrial Section of the Zoning By-law was initiated as a result of the increase in the volume of applications for amendments received by the City for uses that are currently not permitted within industrial areas Light Industrial (LI), Highway Industrial (HI) and General Industrial (GI). In response to these requests, staff reviewed what revisions may be needed and appropriate to recognize a changing industrial landscape, keeping in mind that the concerns being expressed may be, at least partially, due to fluctuating economic conditions. After numerous meetings with members of the industrial community, Planning Staff have tried to provide a balance to needs for the industrial areas to be more flexible to ensure that existing industrial areas with traditional industry can continue to operate without being negatively impacted.
- 104. Planning Staff feel that this has been accomplished through the increase in the allowable uses in both the Highway and Light Industrial Zones, and by increasing the allowable accessory retail along arterial roads in the LI zone. In order to protect these areas Planning Staff are not recommending any significant changes to the allowable uses to the General Industrial zone and no changes to the uses in the Business Park and Restricted Industrial zones. In Staffs opinion the proposed changes to the Official Plan and Zoning By-law would promote additional opportunities in the new industrial landscape will protecting the existing traditional industrial base.

ENVIRONMENTAL MATTERS

105. There are no environmental matters directly related to the recommendation.

ALTERNATIVES

106. There are two alternatives available for consideration by General Committee:

Alternative #1

General Committee could not accept any of the proposed changes and the existing permitted uses under Section 7.0 and the definitions in Section 3.0, outdoor storage standards under Section 4.11 and the Accessory Retail Uses Section 7.2.2 of the Comprehensive Zoning By-law remain status quo

This alternative is not recommended as it would not address the comments and concerns that staff have heard from industrial land owners and residents.

Alternative #2

General Committee could modify and accept some of the proposed changes and the existing permitted uses under Section 7.0 and the definitions in Section 3.0, outdoor storage standards under Section 4.11 and the Accessory Retail Uses Section 7.2.2 of the Comprehensive Zoning By-law.

This alternative is not recommended by Staff as it would not be in keeping with the comments and concerns from the industrial land owners and residents.

FINANCIAL

107. There are no financial implications for the Corporation resulting from the proposed recommendation.

LINKAGE TO 2010-2014 COUNCIL STRATEGIC PLAN

- 108. The recommendations included in this Staff Report support the following goals identified in the 2010-2014 City Council Strategic Plan:
 - Direct and Manage Economic Growth
 - Strengthen Barrie's Financial Condition
 - Manage Growth and Protect the Environment

Attachments:

Appendix "A" - Proposed Permitted Uses in Table 7.2

Appendix "B" - Proposed Mapping for the Industrial Zones and General Commercial

Appendix "C" - Proposed Changes to Section 3.0 "Definitions"

Appendix "D" – Proposed Changes to Section 4.11 "Outdoor Storage Standards" Appendix "E" – Proposed Changes to Section 7.2.2 "Accessory Retail Uses"

Appendix "A" Proposed Changes to the Industrial Zones

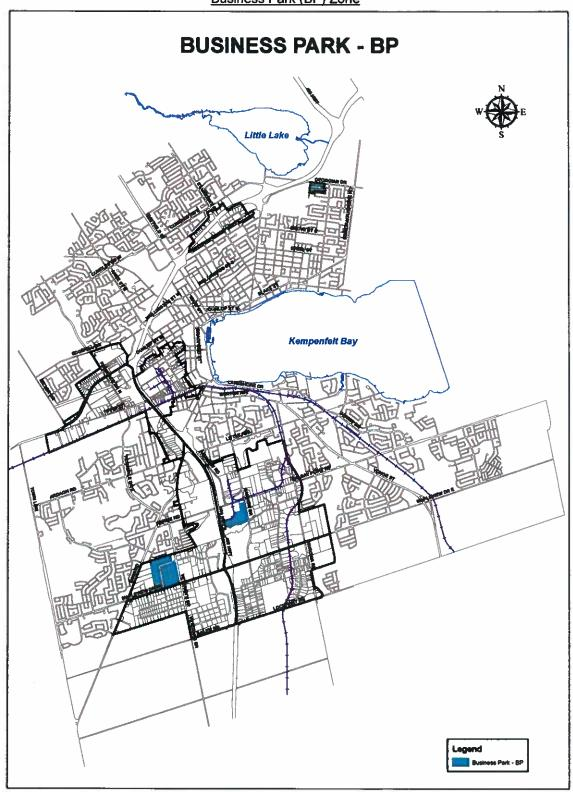
- Currently only permitted in the existing Service Industrial (EM3) Zone
- Proposed new use in the Zone

HERE THE STATE OF	THE SHIP OF THE S	Table 7.2	The Table	HOTEL BURNE	ESTAN MARK		
Uses	Zones						
	Business Park (BP) (Formally EM1- Business Park)	Light Industrial (LI) (Formally EM1- Business Park and EM3-Service Industrial Zones)	Highway Industrial (HI) (Formally EM2- Highway 400 Industrial)	General Industrial (GI) (Formally EM4- General Industrial)	Restricted Industrial (RI) (Formally EM5- Restricted Industrial)		
Industrial Uses		· 有意识的 "是有意义的	right age of the				
Abattoir				1000000	X		
Animal Shelter		X		X			
Bakery		Х	Х	Х			
Concrete Product Manufacturing				X			
Concrete Ready Mix Plant					Х		
Excavation and Processing of Mineral Aggregate Resources					х		
Foundry				X	Х		
Manufacturing and Processing in Wholly Enclosed Buildings	Х	х	х	х	х		
Manufacturing, Refining, or Rendering of Noxious Products					х		
Medical Marihuana Production Facility				X			
Material Recovery Facility	-1			X ⁽¹⁾	X ⁽¹⁾		
Outdoor Storage		X	X	X	Х		
Outdoor Storage of Sand, Gravel, Stone, Soil or Salt					х		
Printing and Publishing	X	X	X	X			
Rail Transfer Facility		X	X	Х			
Recyclable Materials Transfer Station				X ⁽¹⁾	X ⁽¹⁾		
Recycling Facility Concrete And/Or Asphalt					х		
Rental Store Excluding Video and Electronic Rentals		х		x			
Research/Development Facility	X	X	Х	Х			
Self Storage	2 10	X		X			
Truck Terminal			0.00	X			
Warehousing in wholly enclosed buildings excluding self storage	Х	х	х	х			
Wholesale Establishment		X	X	X			

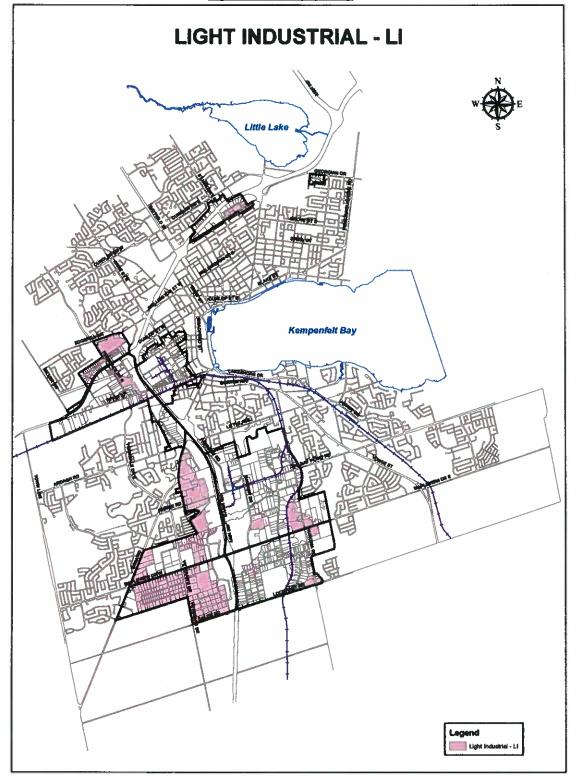
Accessory Employee Use	Х	Х	Х	Х	Х
Accessory Retail	Х	X	Х	Х	
Adult Entertainment Parlour				X	
Assembly Hall	Х	Х	X		
Automotive Repair Establishment		Х		Х	
Bank	X	х	X (As part of a multi- tenant building)	2 02022 - 1902 - 1	
Building Supply Centre		X		Х	
Car Wash		X		X	
Conference Centre	Х	Х	X		
Custom Workshop		X	2	Х	
Data Processing Centre	Х	Х	Х	Х	3
Drive Through Facility	Х	Х	X	Х	
Dry Cleaning Establishment		Х		Х	
Fitness or Health Club	X	Х			
Golf Driving Range (outdoor)	10/10-00-0			X	
Hotel, Motel	. X	X	Х		
Miniature Golf (outdoor)		Х			
Nursery or Garden Supply Centre		X		X	
Office	X	X	X	X	5n-
Office, Medical	X	X	X		
Outdoor Display and Sales Area	11	X		Х	
Photography Studio	X	X			
Recreational Establishment	4,000	X			e i
Restaurant as part of multi-tenant building	X	х	х	Х	
Service Store	X	X		Х	-
Trade Centre		X	X		
Transmission Establishment, Cellular and Electronic				х	х
Veterinary Clinic	X	X	1	Х	
Heavy Equipment Dealer	Ste			X	
Kennel				X	
Kennel in wholly enclosed buildings		x		* *	
Commercial School		х			+
Day Nursery	X		-		
Industrial School	^	X		Х	-
muusulai School		<u> </u>		^	
Place of Worship	200	X	98		
Funeral Service Provider		X			
Private Club		X		9 5 6	1

Appendix "B" Proposed Mapping for the Industrial Zones

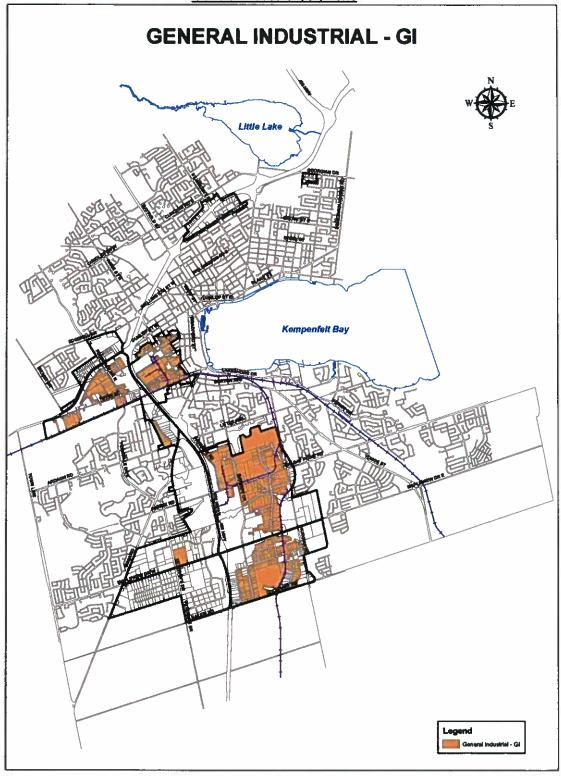
Business Park (BP) Zone



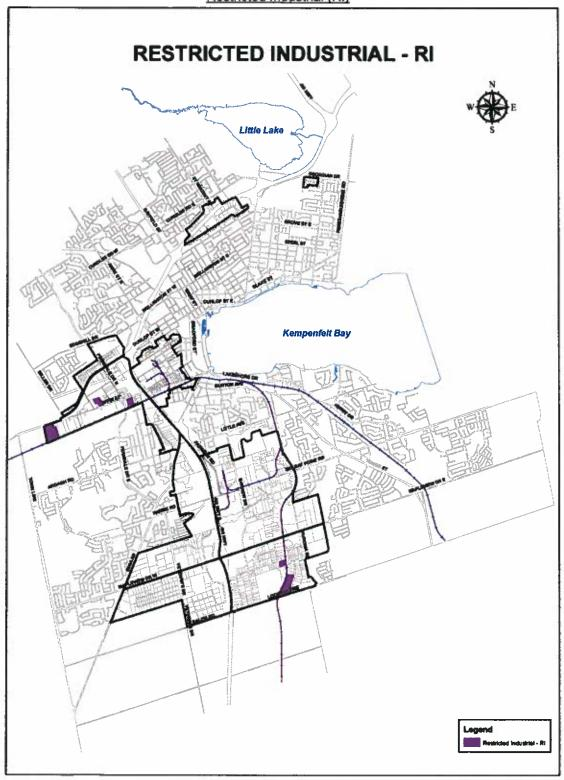
Light Industrial (LI) Zone



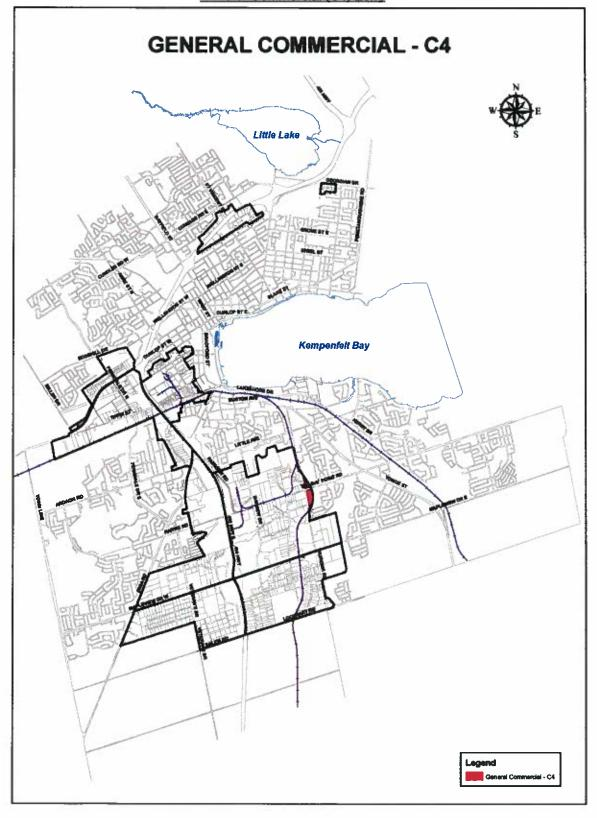
General Industrial (GI) Zone



Restricted Industrial (RI)



General Commercial (C4) Zone



Appendix "C"

Proposed Changes to Section 3.0 "Definitions"

Proposed New Uses with Definitions

- "Medical Marihuana Production Facility shall mean the use of a stand-alone wholly enclosed buildings or structures to possess, produce, ship, deliver, transport, test or destroy medical marihuana or cannabis authorized by a license issued by the federal Minister of Health, pursuant to the Marihuana for Medical Purposes Regulations."
- "Funeral Service Provider shall mean a wholly enclosed building for the purpose of furnishing funeral services to the public and may include facilities for the preparation of the human body for internment or cremation, and may include facilities for cremation, but shall not include ceremonies such as celebrations of life or wakes."

Revision to Existing Definitions (new section highlighted)

- "Manufacturing and Processing shall mean a wholly enclosed building in which the process of producing or assembling a product by hand or mechanical power and machinery is carried on. Such facilities may also sort and separate materials, and may include hydroponic uses, but shall not include a material recovery facility, concrete ready mix plant, excavation and processing of mineral aggregate resources, manufacturing/rendering or refining of noxious products, a recycling facility for concrete and/or asphalt, and a medical marihuana production facility
- "Warehouse shall mean a wholly enclosed building used for the storage of goods or materials and may include distribution of warehoused goods/materials for the purpose of delivering or transporting. Warehouse shall not include a truck terminal use."

Appendix "D"

Proposed Changes to Section 4.11 "Outdoor Storage Standards"

New Outdoor Storage Provisions

Lot Coverage and Lot Area

Outdoor Storage or Outdoor accessory storage to a permitted use, shall not exceed thirty (30%) of the lot area. Outdoor storage is not permitted on any lot unless there is an existing building with a gross floor area of at least 550 square metres;

Outdoor Storage Adjacent to Highway 400

Outdoor storage shall only be permitted in the side yard and be located in any yard facing Highway 400, unless properly screened by the main building.

Revised Outdoor Storage Provisions (new section highlighted)

Fencing

Any permitted outdoor storage or outdoor storage use which adjoins a street or a lot in any zone other than the zone in which the outdoor storage is located shall be screened from view from the street or lot through the erection and maintenance of stone or masonry wall or chain link fence and appropriate landscaping screen and no such enclosure shall be less than two (2) metres in height. The fence shall maintain the same setback as required for the outdoor storage. Where the height of the outside storage exceeds the height of the fence, coniferous planting shall be provided between the fence and the lot line along the street.

Appendix "E"

Proposed Changes to Section 7.2.2 "Accessory Retail Uses"

Existing Accessory Retail Uses Provision

"Accessory retail uses shall only be permitted in association with uses identified in Table 7.2. Retail that is accessory to a permitted uses shall only be permitted within the same structure and shall not exceed 15% of the gross floor area in the Highway 400 Industrial (EM2) and General Industrial (EM4) to a maximum of 300m² or 25% of the gross floor area in the Business Park (EM1) and Service Industrial (EM3) Zones to a maximum of 300m²."

Revised Accessory Retail Uses Provision (new section highlighted)

"Accessory retail uses shall only be permitted in association with uses identified in Table 7.2. Retail that is accessory to a permitted use shall only be permitted within the same structure and shall not exceed 15% of the gross floor area in the Highway Industrial (HI) and General Industrial (GI) Zones to a maximum of 300m². That lands that are zoned Business Park (BP) and Light Industrial (LI) shall not exceed 25% of the gross floor area. Those lands that are zoned Light Industrial and abut an arterial road as identified on Schedule D-Roads Plan of the Official Plan shall be permitted up to a maximum of 35% of gross floor area for accessory retail uses."

COUNCIL RESOLUTION



City Clerk's Office COUNCIL DIRECTION MEMORANDUM

TO:

Director of Planning - note/action

Director of Building & By-law Services - action

Director of Legal Services - action

Fire Chief - note

FROM:

Dawn McAlpine, City Clerk

DATE APPROVED

BY COUNCIL:

March 30, 2015

15-G-065 PERMITTED USES WITHIN INDUSTRIAL SECTION (7.0) OF THE CITY'S COMPREHENSIVE ZONING BY-LAW 2009-141

- That Part A and B of the Official Plan Amendment, as set out in Appendix "F" of Staff Report PLN023-14, to permit outside storage in both the General Industrial and Highway 400 Industrial designations and include the redesignation of lands to Highway 400 industrial, General Industrial and General Commercial be approved.
- That Section 7.2.1 and Table 7.2 of Comprehensive Zoning By-law 2009-141 be repealed and replaced with the amended table of permitted uses as illustrated in Appendix "A" of Staff Report PLN023-14, with the following amendment:
- a) That permitted uses within the Highway Industrial (HI) Zone Category be amended to add the following:
 - Commercial School;
 - Veterinary Clinic; and
 - Industrial School.
- 3. That the Zoning Map of Comprehensive Zoning By-law 2009-141 be amended as illustrated in Appendix "B" including the Highway Industrial Map.
- 4. That the Zoning By-law Amendment for revisions to Section 3.0 "Definitions" of the Comprehensive Zoning By-law 2009-141 as outlined in Appendix "C" of Staff Report PLN023-14, be approved, with the following amendment:
 - a) Deletion of the words "stand alone" in the definition of Medical Marihuana Production Facility.
- 5. That the Zoning By-law Amendment for revisions and amendments to Section 4.11 "Outdoor Storage Standards" of the Comprehensive Zoning By-law 2009-141 as outlined in Appendix "D" of Staff Report PLN023-14, be approved, with the following amendments:
 - a) Deleting the following:

"Lot Coverage and Lot Area

Outdoor Storage or outdoor accessory storage to a permitted use, shall not exceed thirty (30%) percent of the lot area. Outdoor storage is not permitted on any lot unless there is an existing building with a gross floor area of at least 550 square metres."

b) Adding the following:

"Maximum Permitted Outdoor Storage

Outdoor Storage or Accessory to a permitted use, shall not exceed fifty (50%) percent of the total gross floor area of the main building in both the Light (LI) and Highway (HI) zones."

- 6. That the Zoning By-law Amendment for revisions and amendments to Section 7.2.2 "Accessory Retail Uses" of the Comprehensive Zoning By-law 2009-141 as outlined in Appendix "E" of Staff Report PLN023-14, be approved.
- That Subsection 3 of Site Plan Control By-law 99-312 be amended to read as follows:
 - a) "That all properties that are zoned Restricted Industrial (RI) and Business Park (BP) be and they are hereby designated as site plan control areas."
- 8. That pursuant to Section 34 (17) of the Planning Act, no further public notification is required for the passing of this By-law.
- 9. That staff in the Legal Services, Building and By-law Services and Planning Departments investigate and report back to General Committee on the Feasibility of establishing similar municipal licensing requirements as the City of Mississauga with respect to Building Fire Code inspections as well as requirements for a criminal records check for operators and employees of a facility. (14-G-240) (PLN023-14) (File: D14-IND) (P94/04, P12/14)