

800m BUFFER



Home » Essa & Bradford Corridor Study

MAP INFORMATION

Map your thoughts

To be able to drop a pin on the map, you will need to register and sign in. Your username will appear after any comments you make.

Please drop a pin on the area of the map to add a comment or photo. We would like you to share where you think there are opportunities to enhance Essa Road and Bradford Street as the city grows and intensifies:

View more »







ADD A PIN

Select a pin below and drag it on to the map



Intensification Opportunity



Community Feature

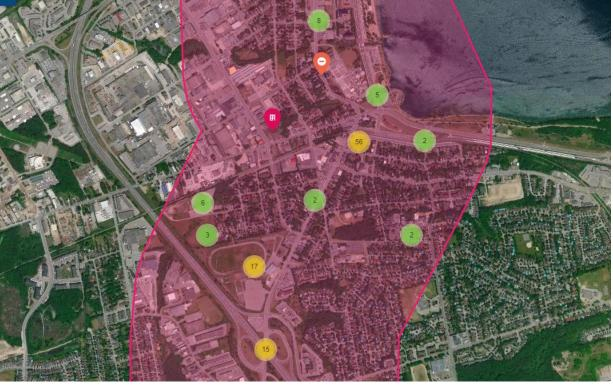


Movement and Mobility



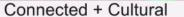
Needs Improvement













Efficient + Active



Compact + Human Scale





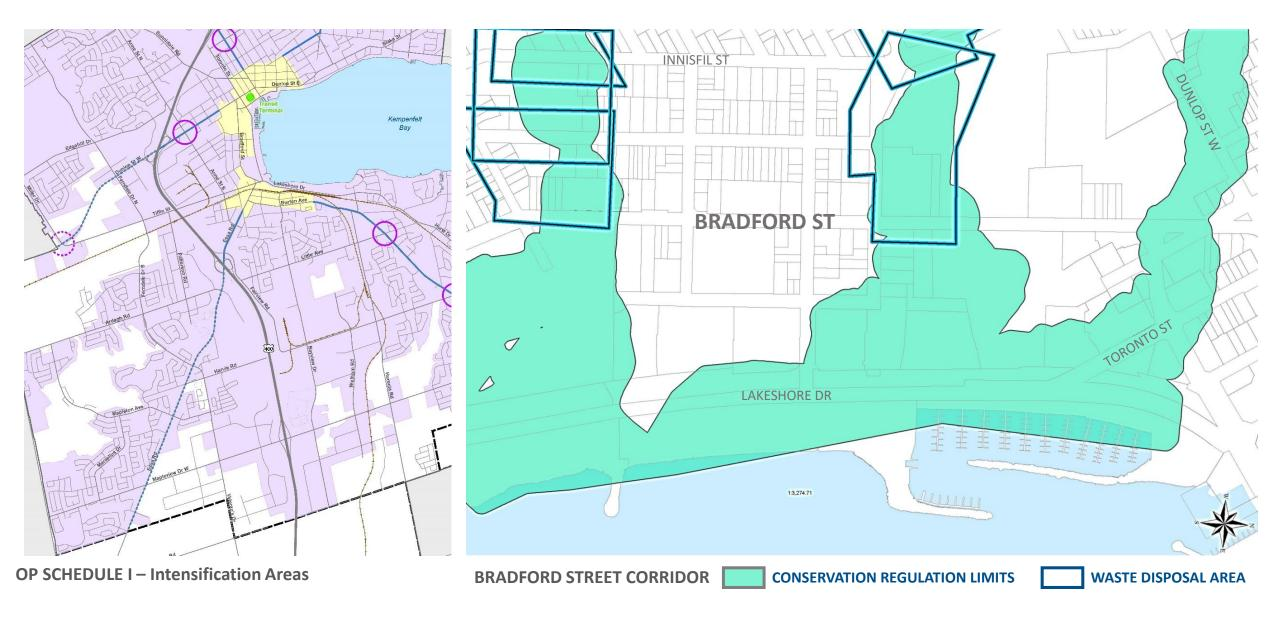


Safe + Accessible



Livable + Sustainable



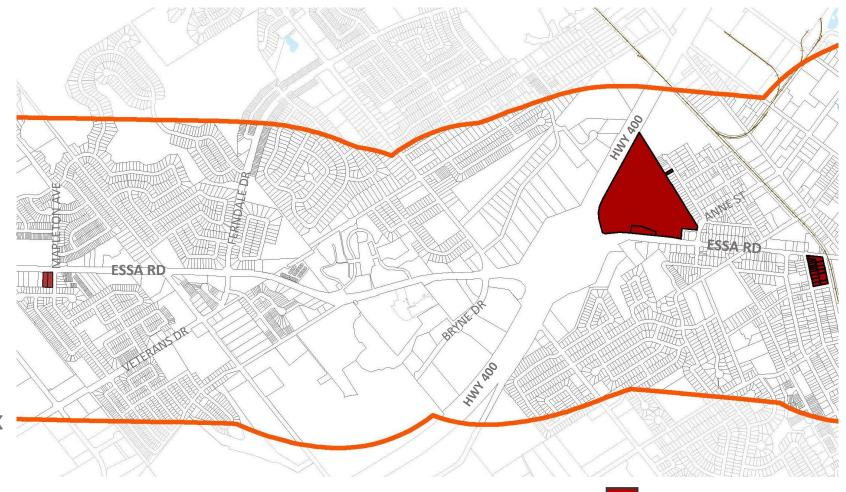




SITE SELECTION CRITERIA

- **POLICY FRAMEWORK**
- **SITE CONTEXT**
- **PROPERTY & BUILDING CONDITIONS**
- **DEVELOPMENT POTENTIAL**
- PUBLIC & STAKEHOLDER FEEDBACK

PROPERTY OWNER FEEDBACK





EXISTING ZONING

ESS RO MAPLETON AVE

EXISTING AERIAL IMAGE

EXISTING MASSING DEMONSTRATION

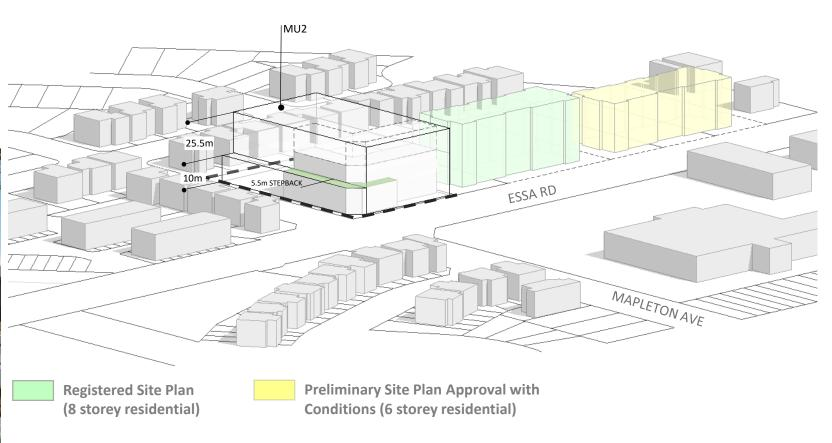


PROPOSED ZONING

MU2

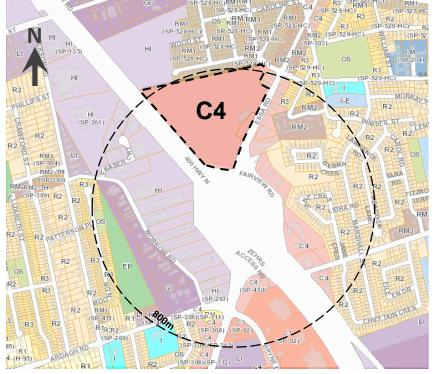
CITY OF BARRIE CONCEPTUAL RENDERING 2017

PROPOSED MASSING DEMONSTRATION



CONCEPTUAL DEMONSTRATION

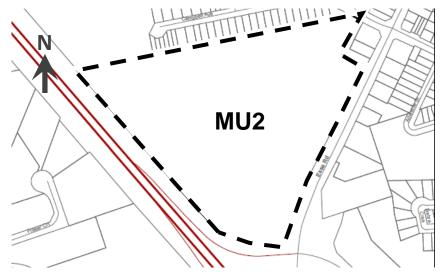
EXISTING ZONING



EXISTING AERIAL IMAGE



PROPOSED ZONING



- **GATEWAY TO DOWNTOWN / WATERFRONT**
- **COMPLETE COMMUNITY / MIXED-USE**
- **COMPACT DEVELOPMENT**
- A RANGE OF BUILDING TYPES & UNITS
- **CONNECTED & WALKABLE**
- **DISTINCTIVE & ATTRACTIVE WITH A** STRONG SENSE OF PLACE
- SUSTAINABLE / GREEN DEVELOPMENT

CONCEPTUAL DEMONSTRATION





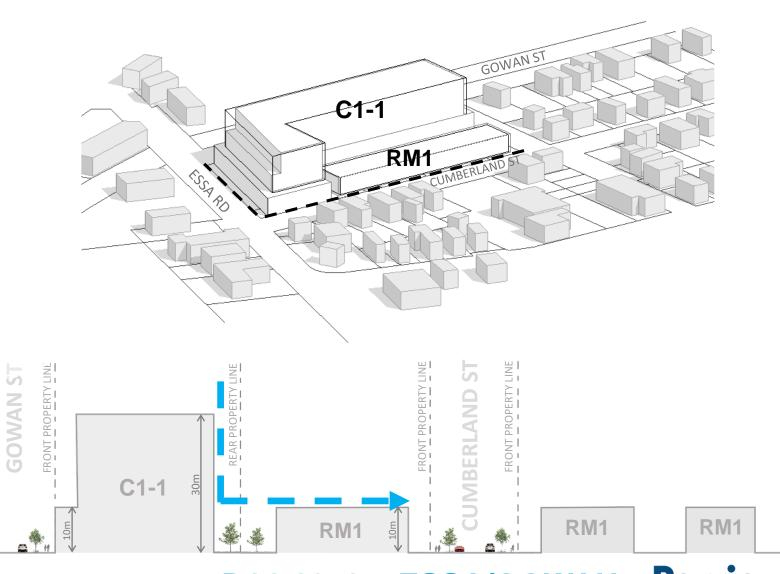
EXISTING ZONING

RM2 GOWAN ST RM₁ CUMBERLAND ST RM₁



EXISTING AERIAL IMAGE

EXISTING MASSING DEMONSTRATION

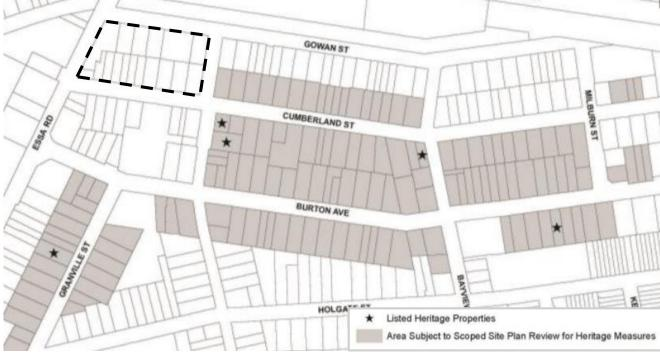















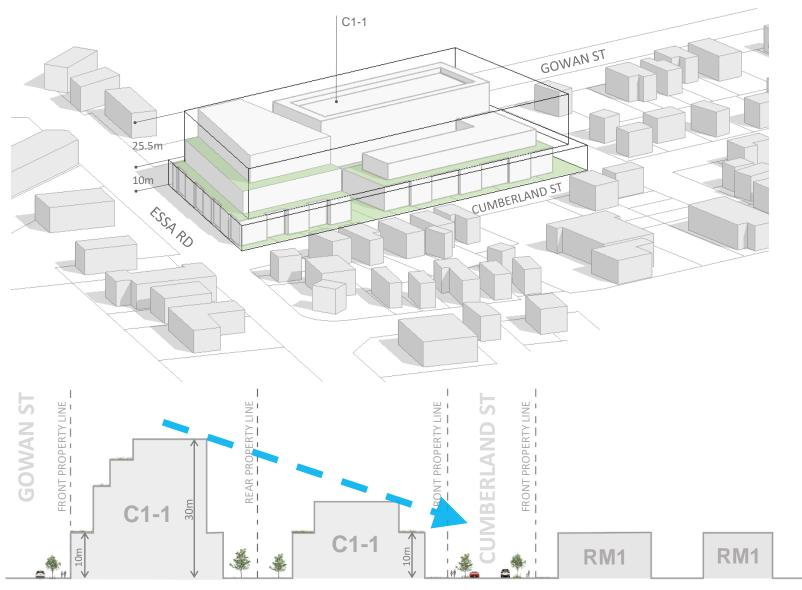
PROPOSED ZONING





CONCEPTUAL DEMONSTRATION

PROPOSED MASSING DEMONSTRATION



NEXT STEPS

Proposed Sites for Rezoning & Staff Report

- Staff will consider and incorporate feedback from Public Meeting
- A Staff Report with a recommendation on the proposed re-zonings will be scheduled in the fall of 2019

Policy Directions for New Official Plan & Zoning By-law

- Policy directions stemming from the Essa-Bradford Corridor Study will be reviewed and considered further through the new Official Plan and Zoning By-law projects
- Anticipated approval of the new Official Plan and Zoning By-law in the spring and fall of 2020, respectively