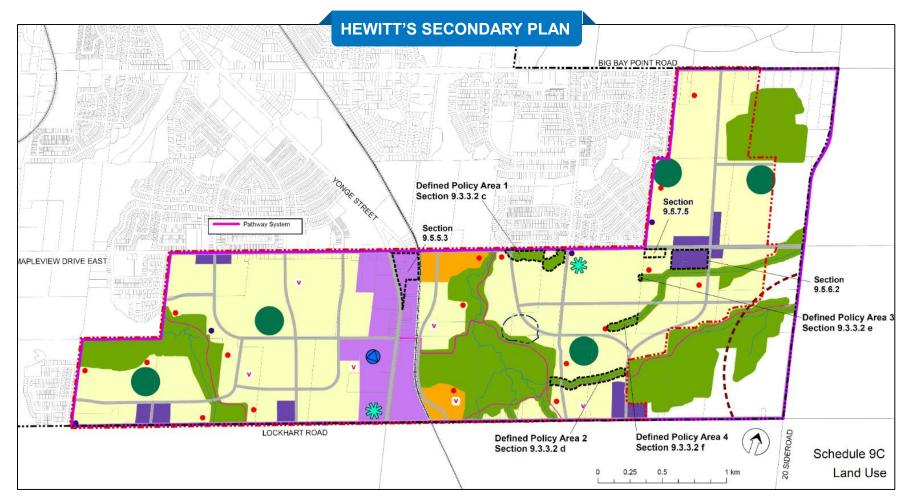


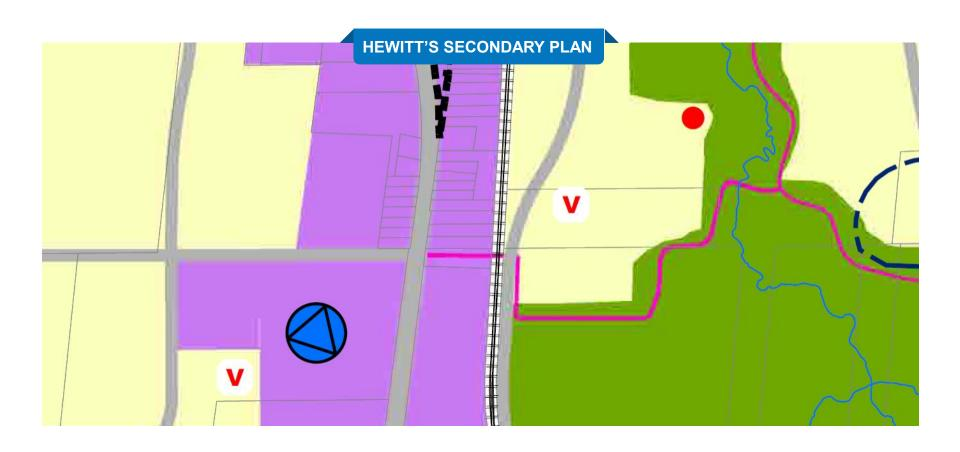


## CONTEXT

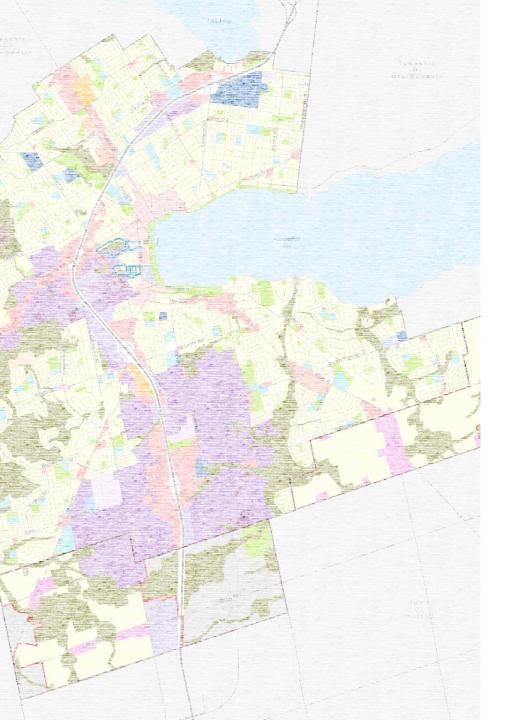




## **BACKGROUND**







# JUNE 3, 2019

### **COUNCIL MOTION 19-6-166**

"Staff in the Planning and Building Services be directed to undertake the process to remove the Pathway System Symbol noted at 965 Yonge Street on all Official Plan schedules for the Hewitt's Secondary Plan and enhance text within the Official Plan to further clarify that the pathway system is conceptual in nature and subject to refinement when development applications proceed"





### **MASTER PLAN UPDATE: TRANSPORTATION**

### **MMATMP**

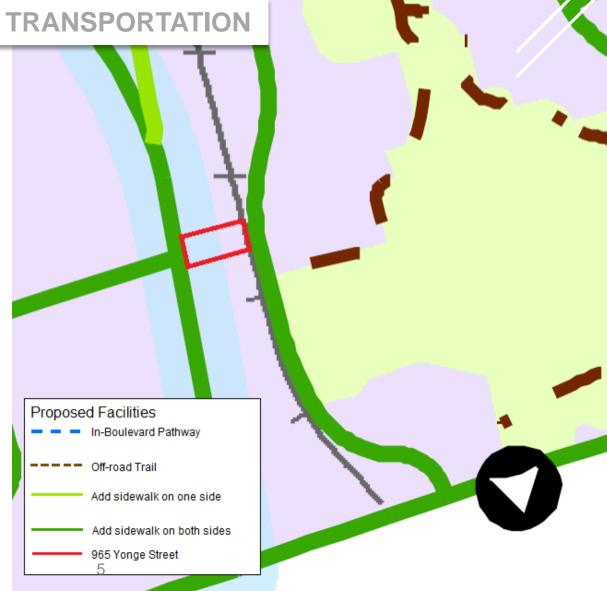
An update of the Multi-Modal Active
Transportation Master Plan (2014)

MAY 13, 2019
Endorsed by Council

### TRAILS MASTER PLAN

Includes a Trails Master Plan, which further refines the locations of the pedestrian pathways throughout the City







## AMENDMENTS

### PROPOSED TEXT AMENDMENT

"a system of pathways will be developed primarily in the Natural Heritage System based on the conceptual system on the attached Schedules. The pathway system is conceptual in nature and shall be subject to further study and refinement to the satisfaction of the City, in conformity with the Multi-Modal Active Transportation Master Plan, and in consultation with the applicable conservation authority and the landowners".



### WHAT NEXT?



### **TECHNICAL REVIEW**

**Completing technical review** 



### CONSISTENCY

Staff ensuring consistency with the Master Plan Update: Transportation (2019)



### **TEXT AMENDMENT**

Staff pinpointing proper language being included in text amendment



### **STAFF REPORT**

Being targeted by the end of 2019



