

Public Meeting Presentation

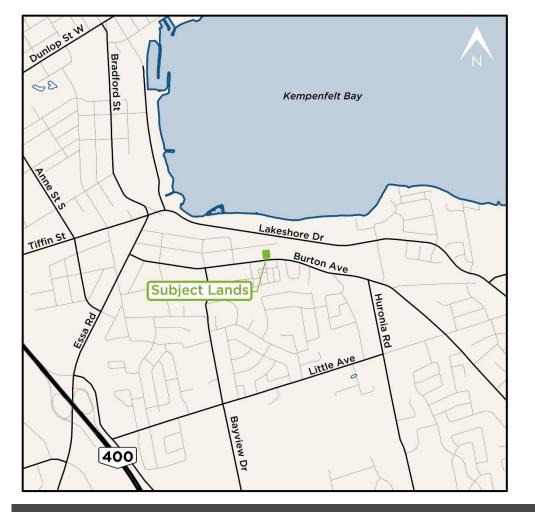


181 Burton Avenue

8952175 Canada Corp. o/a Uplands Holding

> City of Barrie October 5, 2021





Location:

- North Side of Burton Avenue, west of Huronia Road and east of Bayview Drive.
- Within the City of Barrie's Urban Growth Centre (UGC).

Property Location

181 Burton Avenue

Aerial View




- Vacant property
- Approximately ½ acre in size

Property dimensions = 49.5 metres by 40.3 metres



Street View



Official Plan Designation and Zoning

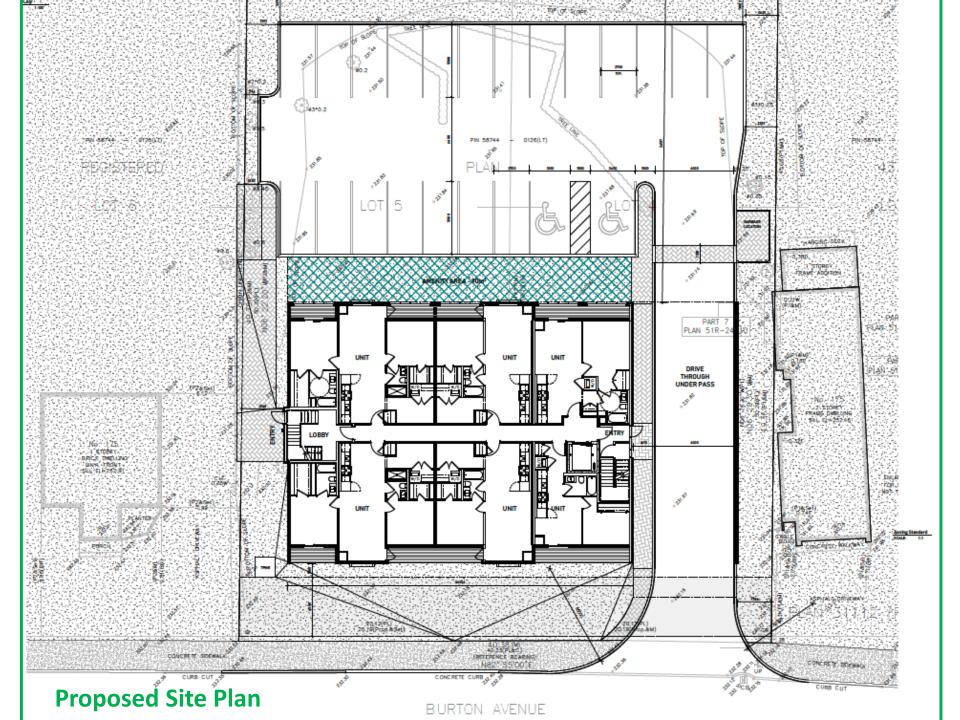


- Designated General Commercial in the City of Barrie Official Plan and Zoned C4 by Zoning By-law 2009-141.
- Requested Zone Category Mixed Use Corridor 2 (MU2).



- 22 Condominium Units
- 3 storey building
- 12 one bedroom and 10 two bedroom units.
- Parking and amenity area behind the building

Development Details



Proposed Elevations



Comments from the Virtual Open House

- Front and Rear Yard Setbacks full compliance with Zoning By-law.
- Grading Will use stepping slopes where required.
- Garbage management Will be on-site management.
- Barrier Free units In accordance with Ontario Building Code.
- Bird friendly glass balconies Architect to investigate prior to Site Plan Approval.
- Traffic Widening proposed, current commercial zoning would generate more traffic than proposed residential use.
- Loss of view from Woodcrest Road existing on-site trees exceed three storeys Woodcrest Road is +/- 20 metres higher than Burton Avenue



Technical Reporting

- Architectural Drawings including a Preliminary Site Plan
- Planning Justification Report
- Property Survey
- Technical Reports including:
 - Environmental Impact Study
 - Noise Report
 - Geotechnical Report
 - Functional Servicing and
 - Stormwater Management Report



